1	Moving forwards? Palynology and the human dimension
2	
3	
4	Kevin J. Edwards ^{a,b,*} , Ralph M. Fyfe ^c , Chris O. Hunt ^d , J. Edward Schofield ^a
5	
6	^a Department of Geography and Environment, School of Geosciences, University of
7	Aberdeen, Elphinstone Road, Aberdeen AB24 3UF, UK
8	^b Department of Archaeology, School of Geosciences, University of Aberdeen, Elphinstone
9	Road, Aberdeen AB24 3UF, UK
10	^c School of Geography, Earth and Environmental Sciences, Plymouth University, Plymouth
11	PL4 8AA, UK
12	^d School of Natural Sciences and Psychology, Liverpool John Moores University, Liverpool
13	L3 2AJ UK
14	
15	
16	
17	* Corresponding author. Tel.: +44 1224 272346; fax: +44 1224 272331.
18	E-mail address: kevin.edwards@abdn.ac.uk (K.J. Edwards).
19	
20	
21	
22	ABSTRACT
23	For the greater part of the last century, anthropogenic palynology has made a sustained
24	contribution to archaeology and to Quaternary science in general, and pollen-analytical
25	papers have appeared in Journal of Archaeological Science since its inception. The present
26	paper focuses selectively upon three areas of anthropogenic palynology, enabling some
27	assessment as to whether the field is advancing: land-use studies, archaeological site study,
28	and modelling. The Discussion also highlights related areas including palynomorph
29	identification and associated proxies. There is little doubt that anthropogenic palynology has
30	contributed to the vitality of pollen analysis in general, and although published research can
31	be replicative or incremental, site- and landscape-based studies offer fresh data for further
32	analysis and modelling. The latter allows the testing of both palynological concepts and
33	inferences and can inform archaeological discovery and imagination. Archaeological site

34	studies are often difficult, but palynology can still offer much to the understanding of
35	occupation sites and the discernment of human behaviour patterns within sites.
36	
37	Keywords: palynology; land-use history; on-site studies; modelling
38	
39	
40	
41	1. Introduction
42	
43	Since the employment of pollen analysis in human contexts over half a century ago (Firbas,
44	1937; Iversen, 1941; Fægri, 1944; Godwin, 1944), anthropogenic palynology has made a
45	sustained contribution to archaeology, archaeological science and the wider realms of
46	palaeoecology and Quaternary science (Behre, 1986; Birks et al., 1988; Edwards and
47	MacDonald, 1991; Bell and Walker, 2004; Roberts, 2014). From its first volume, pollen
48	analysis has featured in the pages of Journal of Archaeological Science (Dimbleby and Evans
49	1974; Greig and Turner 1974) – perhaps not a total surprise given that soils palynologist
50	Geoffrey Dimbleby was a first editor – and this has continued. The number of papers
51	containing a sole or substantial pollen content remained relatively constant over the first 20
52	years of the journal's life and has increased since then (Fig. 1a-b); however, allowance must
53	be made for the increase in the number of all archaeological science articles published over
54	time (Fig. 1c), which itself reflects the health of the field in general. Caveats clearly apply to
55	the use of such data and the mode of extraction (see the caption to Fig. 1), but palynology
56	obviously represents a recognisable component in the journal's profile and, indeed, following
57	Dimbleby, two of the outlet's editors (Kevin Edwards 1983-92, and Chris Hunt 2011-14)
58	have also been palynologists as have other members of the editorial board.
59	
60	This is not the place to produce an in-depth analysis of the metrics associated with
61	palynological papers within the Journal of Archaeological Science. As intimated, palynology
62	is a mainstay of palaeoecology and Quaternary science, and journals covering these fields
63	contain impressive numbers of palynological papers in their own right (Table 1). While many
64	of these articles are concerned with anthropogenic topics, or are of relevance to human
65	activity, that cannot be said to apply to the majority of them. In addition, there are journals
66	for which palynology is a strength or even dominant, most notably Review of Palaeobotany
67	and Palynology, Grana and Vegetation History and Archaeobotany.

69 We focus selectively upon three areas of anthropogenic palynology which enable us to assess 70 whether the field is advancing. This paper does not claim to be comprehensive and there are 71 areas which are not covered here at all, even if they could have relevance to the practice of 72 humanly-related palynology (e.g. automated pollen counting [Holt and Bennett, 2014], 73 genetics [Parducci et al., 2013], many related proxies [O'Brien et al., 2005; Meadows, 2014], 74 and, of course, dating issues [Whittle et al., 2011]). Similarly, we barely address the issue of 75 microscopic charcoal and fire which have a long and continuing history in palynology (cf. 76 Swain, 1973; Patterson et al., 1987; Bradshaw and Sykes, 2014; Sadori et al., 2015). It does, 77 however, cover key areas which could contribute to priority research questions identified for 78 palaeoecology (Seddon et al., 2014). 79 2. Can traditional land-use employments of palynology still inform and surprise us? 80 81 82 The investigation of the past relationship between vegetation and people has classically 83 involved the study of pollen and associated proxies (e.g. fungal spores, microscopic charcoal) 84 preserved within stratified, waterlogged deposits such as lake mud and peat (Fægri et al., 85 1989). The spatial scale of the vegetation reconstructions possible through this method are 86 highly dependent upon the size of the pollen site under investigation; put very simply, small 87 diameter sites such as woodland hollows will provide information about fine-scale vegetation 88 patterns immediately around the sampling location, whilst large lakes record the regional 89 picture (cf. Jacobson and Bradshaw 1981; Prentice 1985; Sugita 1994; Bradshaw 2007). The 90 conventional methodological approach has been to make inferences based upon the analysis 91 of a single core that is deemed by the investigator to be representative of changes occurring 92 throughout the landscape in question. Research into multiple pollen profiles spread across the 93 same site (e.g. Edwards, 1983; Waller, 1998), or combining data across a network of 94 locations (e.g. Tipping, 2010; Ledger et al., 2014), whilst time consuming, can offer more 95 precise details about the spatial patterning in vegetation and the impact of prehistoric society 96 on land cover (e.g. Lechterbeck et al., 2014; Woodbridge et al., 2014). 97 98 Advances in the modelling and simulation of vegetation using practical tools that incorporate 99 knowledge about pollen production, transport and deposition (e.g. Sugita, 2007a, 2007b; 100 Gaillard et al., 2008), plus the widening availability of an expanding number of large pollen

101 datasets though on-line databases such as the European Pollen Database

102 (http://www.europeanpollendatabase.net/; Fyfe et al., 2009) and Neotoma

103 (http://www.neotomadb.org/), mean that the discipline may grow to rely less upon the

104 'traditional' field- and laboratory-based empirical studies described above for all its answers

105 (see section 4 below). Nevertheless, conventional pollen analytical investigations still

106 continue to play a key role within the discipline, not least in the empirical testing of models

and simulations, the filling of gaps in the spatial and temporal coverage of vegetation

108 histories, refining existing patterns, and challenging ideas and knowledge. This can be

109 exemplified through a brief examination of selected aspects of recent pollen-analytical

110 research from some of the North Atlantic islands colonised by Norse/Viking settlers during

111 the late first millennium AD (Fig. 2).

112

113 In the Faroe Islands, pollen-analytical studies have played a crucial role in the re-examination 114 of the timing of first human settlement. On the basis of saga literature and the archaeological 115 record, the initial settlement ('landnám') of this island group has normally been ascribed to the arrival of Norse settlers sometime during the early 9th century AD; this being despite 116 117 evidence to the contrary appearing in another contemporary literary source – *De Mensura* 118 Orbis Terrae, written around AD 825 – in which the Irish monk, Dicuil, stated that anchorites 119 had reached lands fitting the description of the Faroe Islands in advance of the 'northmen 120 pirates' (Tierney, 1967; Dugmore et al., 2005). Jóhansen (1971) was the first to present 121 palynological evidence for a possible pre-Viking presence, though the timing (given as ~AD 600-700) surrounding his discovery of Avena (cf. oats) pollen in a profile from 'ancient 122 123 Celtic fields' disturbed by burrowing puffins on Mykines (Jóhansen, 1979) was later brought 124 into question (e.g. Buckland et al., 1998). Yet the early cultivation of cereals was also 125 subsequently indicated at Eiði on the island of Eysturoy (Hannon et al., 2005) and especially 126 at Hovsdalar, Suðeroy, where optimising methods for the detection of cereal-type pollen 127 grains revealed a pollen curve for *Hordeum*-type (barley) extending back to ~AD 560 128 (Edwards et al., 2005a, 2005b). Most recently, the discovery of carbonised barley grains 129 appearing in peat ash of anthropogenic origin at A Sondum on the island of Sandoy, and radiocarbon-dated to the 4-6th centuries AD (Church et al., 2013; Fig. 3), delivers strong 130 131 archaeological evidence for an early human presence that offers justification for the 132 interpretation arising from the pollen-analytical evidence. This 'process' finds echoes in 133 palynological inferences surrounding the determination of a hunter-gatherer occupation of 134 certain areas within the Northern and Western Isles of Scotland, which, for a long time, had 135 no proven cultural reality (Gregory et al., 2005; Edwards, 2009).

137 In Iceland – where Norse settlement is dated to around AD 870 – an important landscape-138 scale question that palynologists have been addressing is the spatial extent of tree birch 139 (Betula pubescens) woodland at the time of colonisation and how this became diminished 140 following the arrival of people. Common perception of past woodland coverage in Iceland has been heavily influenced by a comment made by Ari the Wise in the 12th century 141 142 *Íslendingabok* (Book of the Icelanders) which stated that woodland at the time of *landnám* 143 stretched from the mountains to the seashore (Benediktsson, 1968). This is seemingly borne out by some of the earlier studies (e.g. Einarsson, 1963; Hallsdóttir, 1987) in which pollen 144 diagrams typically demonstrate sharp declines in birch woodland during the 10th century 145 which have been directly linked to clearance. Not unexpectedly perhaps, this seems to be an 146 147 over-simplification of the picture, and as the number of pollen-analysed sites has expanded, it 148 has become clear that many exposed high altitude and coastal locations have always been 149 very open in character (Erlendsson et al., 2009). Furthermore, whilst human impact at 150 *landnám* did undoubtedly lead to an overall decline in woodland, the rates and patterns of 151 reduction are more variable than was first envisaged. For example, pollen data produced by 152 Lawson et al. (2007) for the inland district of Mývatnssveit shows a steady regional decline in Betula pollen over a period of ~400 years following settlement, demonstrating a slow 153 154 drawdown on the woodland resource, possibly involving active management, rather than the 155 rapid destruction of otherwise valuable birch woodland (Fig. 4). This led the authors to 156 speculate that substantial patches of birch may have survived in many areas long after 157 landnám, but are simply not being widely detected because the pattern of sampling has 158 predominantly focused around the farms where human impacts would presumably have been 159 most intense.

160

161 The Norse diaspora led not only to the dispersal of people across the North Atlantic but also 162 the deliberate and accidental movement of flora and fauna (cf. Sadler and Skidmore, 1995). 163 Pollen analysis provides a powerful tool for tracing the introduction and spread of non-native 164 plants, and has been used in Greenland to advance the debate regarding what constitutes the 165 'Old Norse' (anthropochorous) element within the modern flora. One of the most striking 166 features noted by Fredskild (1973, 1988) in his pollen diagrams from Qassiarsuk, south 167 Greenland, is the appearance and expansion of *Rumex acetosella* (sheep's sorrel) after 168 landnám (AD 985), leading him to conclude that the species was introduced by the Norse 169 settlers. More recently, palynological studies representing a network of sites around Norse

170 farms located in the former Eastern Settlement of Greenland have allowed the production of a 171 series of maps at regular (100 year) intervals that trace the dispersal of the plant through the 172 wider landscape and confirm its status as a key biostratigraphic marker for settlement 173 (Schofield et al., 2013). The synthesised data do, however, reveal some subtleties. At certain 174 locations (e.g. Sissarluttoq; Fig. 5) the rise in *R. acetosella* pollen following *landnám* is 175 delayed, while in another instance the pollen from the plant is absent. This might indicate that 176 the plant was introduced – presumably from Iceland – at only selected locations from which 177 it subsequently spread rapidly to most of the other farmsteads. The variable abundances of R. 178 acetosella pollen depicted at sites on the maps also stimulate debate about what effect any 179 differences in the size, function or role of farms might have had on creating suitable habitats 180 for the plant to flourish.

181

182 The impact of Norse colonists across each of the North Atlantic island environments can be 183 recognised through a widely repeatable palynological 'footprint' for human settlement in 184 pollen diagrams (Edwards et al., 2011a). A defining aspect of this signature (Fig. 5) is an 185 increase in dung (coprophilous) fungal spores reflecting the introduction of domesticated 186 grazing animals (primarily sheep, cows and goats) to landscapes as part of the settlement 187 process (cf. Schofield and Edwards, 2011). Since the last major review of Quaternary pollen 188 analysis (Seppä and Bennett, 2003), significant progress has been made with the 189 identification, taphonomy, indicative value and quantification of such non-pollen 190 palynomorphs (NPPs) as part of the wider palynological method, and this has now become an 191 important aspect of investigations into land-use history. In particular, the analysis of fungal 192 spores which are typically present in sample residues alongside pollen, but were for long 193 ignored by palynologists (especially Sporormiella-type, Sordaria-type and Podospora-type), can be demonstrated as a powerful proxy for tracing the past impacts of herbivory (e.g. van 194 195 Geel et al., 2003; Blackford and Innes, 2006; Cugny et al., 2010; Feeser and O'Connell, 196 2010; Schofield and Edwards, 2011; Baker et al., 2013). New advances in the extraction and 197 amplification of ancient DNA (aDNA) from sedimentary sequences are likely to proliferate 198 into archaeological science to aid identification of grazing animals (e.g. Giguet-Covex et al., 199 2014). Applying aDNA to existing sequences with clear pollen and NPP indicators for human 200 management may result in great advances in understanding how people and animals shaped 201 their landscapes.

202

Human-environment interaction in the Anthropocene has been identified as one of six key themes linked to priority research questions in palaeoecology (Seddon et al. 2014). The case studies presented from the North Atlantic arena demonstrate that traditional studies of landuse history through pollen analysis can continue to play a central role in advancing our understanding of when human activities 'began altering ecosystems at globally relevant scales and how ecosystems responded in these human-mediated landscapes' (ibid. p. 259).

209

210 **3.** Palynology of archaeological sites

211

212 Archaeological sites present many problems, but also opportunities, for the understanding of 213 past human environments and activities. In northern latitudes at least, soil palynology 214 represents the most frequently adopted approach to the pollen-analytical investigation of 215 archaeological sites. There is an extensive body of published research in the area and it would 216 be invidious not to note Dimbleby's long and substantial contribution (summarized in 217 Dimbleby, 1985) that had its beginnings in soil pollen methodology (Dimbleby, 1957, 1961a, 218 1961b) and an appreciation of landscape-scale human modification (Dimbleby, 1962). This 219 work has laid a foundation for much subsequent research in a variety of archaeological 220 contexts (e.g. Bakker and Groenman-van Waateringe, 1988; Segerström, 1991; Kelso, 1994; 221 Tipping, 1994; Edwards and Whittington, 1998; Whittington and Edwards, 1999; Groenman-222 van Waateringe, 2011).

223

224 The terrestrial deposits which characterise many archaeological sites are reflective of 225 taphonomic pathways which are far from the relatively well known systems typical of lakes 226 and mires (Tweddle and Edwards, 2010). By their very nature, archaeological sediments are 227 liable to have been disturbed and are typically heterogeneous, combining a mixture of 228 materials from different sources (Greig, 1981). This applies, for example, in the case of 229 artificially accreting soils (plaggens or anthrosols), whose pollen content may be derived 230 from the *in situ* vegetation (crops and weeds rooted in the soil itself), additions of waste 231 (turves, peat, straw, animal dung, etc.) to fields from house or byre, plus the pollen rain from 232 the surrounding vegetation communities and the background airborne component 233 (Groenman-van Waateringe, 1992; Buckland et al., 2009; Donaldson et al., 2009; Ledger et 234 al., 2015; Fig. 6). The environmental conditions under which pollen is preserved on 235 archaeological sites may, in many cases, also be sub-optimal (i.e. drier and less acidic) when 236 compared with the natural depositional contexts favoured for 'conventional' studies (section

- 237 2). As a consequence, palynologists working on archaeological sites must contend with
- 238 pollen depositional biases, and often low total pollen concentrations and poor pollen
- preservation (Bottema, 1975; Hall, 1981; Hunt, 1994; Weinstein-Evron, 1994; Lebreton et
- al., 2010), although much methodological work has focused upon understanding these issues
- (e.g. Sangster and Dale, 1961, 1964; Havinga, 1967; Davidson et al., 1999; Bunting and
- 242 Tipping 2000; Tipping 2000).
- 243

Important taphonomic work has explored the representativeness and reliability of
palynomorph assemblages from caves (Weinstein, 1981; Weinstein-Evron, 1994; Coles et al.,

246 1989; Diot, 1991; Genty et al., 2001; Simpson and Hunt, 2009; Fig. 7) and fluvial sites

247 (Brush and Brush, 1972; Fall, 1987; Hunt, 1994). Cave deposits show consistent taphonomic

biases where an entrance flora is present (Coles and Gilbertson, 1994) and where animal

vectors are prolific (Hunt and Rushworth, 2005), but otherwise, pollen floras in caves reflect

closely the pollen rain within a few kilometres of the sampling site. In some parts of the

251 world, including central France, southeastern Spain, peninsular Italy and Libya, a substantial

252 proportion of our understanding of Middle and Late Quaternary vegetation and associated

environments, comes from caves. Such geographical areas cannot always furnish suitable

long lake and peat bog records and this is an example of how archaeological sites can be

- useful in plugging significant palynological gaps.
- 256

257 Processes such as suffusion, recycling and bioturbation can relocate material through 258 archaeological deposits and soils, and these processes are a consistent cause for concern for 259 archaeopalynologists. This problem can sometimes be addressed by careful examination of 260 the condition of pollen grains preserved in the sediment. Intrusive or recycled pollen will 261 often be preserved in a visibly different condition to *in situ* organic-walled microfossils. 262 Ultraviolet fluorescence microscopy offers an underused method to assess the stratigraphic 263 integrity of pollen assemblages where mixing is suspected (Hunt, 1998; Yeloff and Hunt, 264 2005). With the advent of digital image analysis, this technique can be applied systematically 265 with little operator error (Hunt et al., 2007a). Pollen fluoresces in the visible wavelengths 266 under UV illumination. As pollen 'ages' taphonomically, the intensity of fluorescence 267 diminishes and colour progresses from blue, through yellow, to orange, red and finally 268 brown. Recycled material appears less bright and further towards the red end of the spectrum 269 than in situ material, whereas intrusive (modern) grains show as blue, and thermally mature 270 (burnt) material as intense light blue (ibid.) (Fig. 8).

272 It should be stressed that palynology is significantly more than basic pollen and spore 273 analysis. Organic particulates are generated by many natural processes and human activities. 274 Many of these particulates preserve well and are amenable to analysis using the palynofacies 275 technique (Hunt and Coles, 1988). Thus the feeding of crop residues to sheep or goats in a 276 Libyan farmstead led to characteristic palynofacies and pollen assemblages (Hunt et al., 277 2001) and humanly-set fires within the Great Cave of Niah in Sarawak, Malaysian Borneo, 278 resulted in characteristic thermally-mature amorphous matter, caused by the heating of cave 279 sediments (Hunt et al., 2007b). In Ludden Dene, Halifax, UK, very distinctive coppicing, fire 280 and regeneration cycles are visible in pollen and palynofacies signatures from charcoal-281 burning hearths (Ibbetson, 2011). 282 283 From earlier beginnings (Turner, 1965; Göransson, 1986; Edwards, 1993), there continues to 284 be a productive development of insights and methods (Mercuri, 2008; Waller et al., 2012; 285 Woodbridge et al., 2014) within the palynology of archaeological sites. Yet in a world where 286 traditional activities and land-use patterns are vanishing before the onslaught of globalisation,

there is still an urgent need to study ethnopalynological patterns caused by a wide range of
actions before these disappear forever. These include aspects of landscape management, and
agricultural, industrial and domestic practices.

290

291 **4.** Modelling vegetation cover from pollen data

292

293 Quantification of vegetation cover from pollen-analytical data has been a long-desired goal of 294 all groups who use such data. The use of pollen to address archaeological questions such as 295 the contextual environmental conditions for a particular site or type of site (e.g. Brown et al., 296 2011), or the scale of woodland clearance during European prehistory (e.g. Fyfe et al., 2014), 297 requires the ability to transform pollen data into a meaningful quantity beyond the relative 298 abundance of different pollen taxa. This is hampered by several factors, notably the 299 differential production of pollen by different plant species and the varying spatial scale of 300 representation of pollen sequences. In essence, the relationship between pollen proportions 301 and the abundance of the source plants in the vicinity of a particular site is not linear (Sugita 302 et al., 1999).

303

304 Approaches to the transformation of pollen to vegetation abundance began in the 1960s 305 (Davis, 1963) and were developed over subsequent decades (Andersen, 1970; Prentice and 306 Parsons, 1983; Prentice, 1985). A resurgence of interest in such approaches was triggered in 307 the early 2000s with the development of the Pollen-Landscape Calibration (POLLANDCAL) 308 network (Gaillard et al., 2008). Significant advances have been made in the transformation of 309 pollen proportions to estimated plant abundance, resulting in the development of a 310 'Landscape Reconstruction Algorithm' (LRA), as described by Sugita (2007a, 2007b). A 311 major advantage of the LRA is that the spatial scale of representation is formally recognised, 312 and indeed is included within the output of the approach, in what is described as the 'relevant 313 source area of pollen' (RSAP). This is best thought of as the distance at which background 314 pollen loading (the regional pollen rain) is constant between sites in a region, and is formally 315 defined in modern pollen-vegetation studies as the distance beyond which the correlation of 316 pollen to vegetation abundance does not change or improve (Sugita, 2007b).

317

318 The modelling approach has been described and discussed at length elsewhere (e.g. Sugita 319 2007a, 2007b; Gaillard et al., 2008; Sugita et al., 2010; Nielsen and Odgaard, 2010; Fyfe et 320 al., 2013; Marquer et al., 2014), but it marks perhaps one of the most significant advances in 321 the analysis of pollen data in recent decades. The LRA comprises two components (Fig. 9). 322 The REVEALS model estimates taxon abundance within the broad region (50-100 km radius 323 around a site) using pollen count data from sites that are taken to be representative of the 324 regional pollen rain (e.g. large lakes). This regional taxon abundance is then used as one input 325 parameter for the LOVE model, which subtracts the background component to estimate 326 vegetation abundance within the source area of target (smaller) sites that are more 327 representative of local plant communities. The LRA requires not only pollen count data from 328 sites that are regional and local in character, but also estimates of the relative pollen 329 productivity (RPP) of the taxa being quantified (Broström et al., 2008), and figures for the 330 fall speeds of the different pollen types involved. The approach has, to date, been evaluated 331 using modern pollen-vegetation comparisons in both northern Europe and North America 332 (e.g. Hellman et al., 2008; Sugita et al., 2010) and much recent work has been focused on 333 specific assumptions inherent within the models. The global application of this model-based 334 approach is limited by the availability of PPEs (pollen productivity estimates) from regions of 335 interest, and much work is currently in progress or being initiated to develop these parameters 336 from areas beyond northwest Europe and North America, such as southern Africa (Duffin and 337 Bunting, 2008), China (Xu et al., 2014) and Greenland (Bunting et al., 2013).

339 The output of the LRA is thus an estimate of plant abundances within a broad region, and 340 within a given radius of the target pollen site. Preliminary results of the application of the 341 LRA to pollen data from Exmoor, southwest Britain, provide insights into spatial patterning 342 of upland vegetation (Fig. 10). It is possible to distinguish *Calluna*-, Poaceae- and 343 Cyperaceae-dominated moorland communities and to estimate how much woodland persisted 344 into the medieval period. Results from the REVEALS model have been interpreted to suggest 345 that landscapes were more open in the past than had previously been assumed from pollen 346 proportions alone (Soepboer et al., 2010; Nielsen et al., 2012; Fyfe et al., 2013; Marquer et 347 al., 2014; but see Davis et al., 2015). Application of the full LRA to landscape research is still 348 in its infancy, with few published studies (Nielsen and Odgaard, 2010; Fredh et al., 2012; Cui 349 et al., 2013; Hultberg et al., 2015), none of which specifically target archaeological questions 350 per se, and the arrangement of plants within the RSAP of a target site (i.e. maps of vegetation 351 cover) cannot yet be determined. One difficulty that still needs to be overcome is that 352 different vegetation patterns may result in the same pollen loading at a particular place in the 353 landscape, leading to problems of equifinality (Caseldine et al., 2008; Bunting and 354 Middleton, 2009).

355

338

An alternative, complementary, approach to the LRA has been to tackle the problem in 356 357 reverse, by starting with hypothetical vegetation arrangements in a landscape (managed 358 within a GIS) and calculating pollen loadings at selected points or locations (Figs. 9, 11). 359 These simulated pollen loadings can then be compared to empirical pollen count data in order 360 to assess the plausibility of hypothetical vegetation arrangements (e.g. Caseldine and Fyfe, 361 2006; Fyfe, 2006; Stedingk and Fyfe, 2009). This has been formally described as the Multiple 362 Scenario Approach (MSA: Bunting and Middleton, 2009). Through this method, 'swarms' of 363 vegetation arrangements can now be modelled and compared to empirical data, to assess the 364 'best fit' through a data/model comparison. The MSA still requires PPEs, estimates of the fall 365 speed of pollen and modelling of a sufficiently large landscape so that the background pollen 366 component is included, but it does offer palynologists a means of testing, rejecting and/or 367 validating different landscape scenarios (Tipping et al., 2009).

368

Both the spatial and temporal scale of pollen data is of critical importance in accurately

370 modelling past vegetation. As described above, the LRA first models regional vegetation

371 (using REVEALS) within a radius of 50-100 km around the pollen site, and then moves on to

372 consider the 'local' vegetation (using LOVE). The spatial scale of 'local' vegetation is 373 dependent on a range of factors, including the size of the sampling site, and the physical 374 arrangement of plants in the landscape (Bunting et al., 2004). It is important that the scales 375 chosen for vegetation reconstruction match the hypothesised impact of people in the 376 landscape: for instance, small-scale ephemeral woodland clearance is unlikely to be 377 distinguished in a regional analysis. The temporal scale of vegetation disturbance is also 378 important. Much recent work around the impact of early Neolithic peoples (e.g. Whittle et al., 379 2011; Whitehouse et al., 2014) has emphasised the short biographies of monument 380 complexes. Unless pollen sequences are sufficiently temporally resolved (through high-381 resolution pollen analysis; cf. Turner and Peglar, 1988; Innes et al., 2004; Edwards et al., 382 2008) and precisely dated, modelling work is unlikely to be helpful in detailing the impact of 383 short-lived 'events' in the archaeological record. The LRA also necessitates a shift in the 384 sampling framework for landscape reconstruction. It is insufficient to have a narrow focus on 385 a small number of pollen sites which have local pollen source areas, as modelling of the 386 wider regional vegetation is also essential. Sugita et al. (2010) have demonstrated that groups 387 of small sites can be used to derive a regional average for vegetation cover, but few regions 388 across Europe, or indeed beyond, possess dense networks of sites which are either 389 sufficiently well resolved or with appropriately detailed chronologies to allow such an 390 approach to be successful at this time.

391

392 Where does this currently leave us, with respect to using a pollen modelling approach to 393 advance archaeological knowledge? Caseldine et al. (2008) and Fyfe et al. (2010) considered 394 the role of such research in integrated projects and the usefulness of the output. They were at 395 pains to stress that the output is a virtual reconstruction of the past that can be considered 396 plausible, whether derived from pollen data (e.g. the LRA) or tested against it (the MSA). 397 Whilst the term 'landscape' has been used here, the output of either the MSA or the LRA is 398 not a landscape reconstruction, but might be better described as a pseudo-landscape, a partial 399 and credible representation of a fraction of the lived experience of communities who had a 400 mutual relationship with the plants around them. Within the constraints of model robustness 401 and data availability, the modelling approach allows us to reject, if necessary, fundamental 402 ideas about the structure of prehistoric or historical landscapes; the recognition of the extent 403 of openness across northwest Europe through application of the REVEALS model is an 404 excellent example of this which should lead to reconsiderations of the structure of Mesolithic 405 environments and interactions (Nielsen et al., 2012; Fyfe et al., 2013; Marguer et al., 2014).

406 Visualisation of plausible pseudo-landscapes, particularly of contrasting vegetation

407 arrangements that might produce a similar pollen loading at a single site (e.g. Winterbottom

408 and Long, 2006), may play an important part in the 'thinking through', or (re-)interpretation of

409 archaeological site data, and thus become part of a new interpretive toolset.

410

411 **5. Discussion**

412

There is no doubting that anthropogenic palynology has contributed great vitality to the
science of pollen analysis. Although published research can be replicative or incremental, it
remains the case that site- and landscape-based studies continually offer fresh data for further
analysis and modelling.

417

418 The future of palynological analysis on archaeological sites is promising, albeit a difficult and 419 frequently frustrating exercise. Palynology can offer much to the understanding of occupation 420 sites, both in terms of the wider vegetational and environmental contexts and in discerning 421 patterns of human behaviour within sites. As stated earlier, scale is of key importance in any 422 modelling work that attempts to address human-environment relationships. If archaeological 423 site palynology is going to share in this aspect of the field (and sharing is not necessarily 424 mandatory for advancement of the sub-discipline), then the up- and down-scaling of models 425 may represent a fertile area of development (cf. Mercuri et al. 2015, p. 4). On- and off-site 426 palynology will undoubtedly continue to play a major role within integrated multi-proxy 427 analyses, and the advances that can be gained from the application of a suite of 428 complementary methods that already include NPPs, traditional archaeobotany and 429 micromorphology, are likely to expand out to include innovative new approaches such as 430 biomarkers (Linseele et al., 2013), sedimentary geochemistry (e.g. D'Anjou et al., 2012) and 431 aDNA (Giguet-Covex et al., 2014).

432

The analysis of NPPs has now become routine within many palynological studies and further advances should be anticipated. Baker et al. (2013) note that certain coprophilous fungal spores (notably *Sporormiella*-type) can now be regarded as clear bioindicators for the presence of grazing animals within the landscape, but some doubt remains about other 'coprophilous' types which are often interpreted in the same manner. An empirical link between the numbers of coprophilous fungal spores preserved in peats and lake muds, and livestock numbers/densities, still needs to be established (Raper and Bush, 2009), while

further testing is required to confirm the extent to which different NPPs can be linked
specifically to the dung of certain animals or groups of herbivores (e.g. Richardson, 2001).

- 443 Although there is exhaustive high-quality monographic documentation of economically-444 useful plants in some tropical regions (for instance Herrera and Urrego, 1996), global 445 coverage is uneven. In island SE Asia for example, the range of subsistence plants is vast and 446 many either produce totally undiagnostic pollen (e.g. Oryza [rice]), or are reproduced 447 vegetatively and do not flower (e.g. many *Dioscorea* spp. [yams]), or generate pollen which 448 does not preserve (cf. Musa spp. [bananas]). One avenue of research in this case might be to 449 investigate the weed floras and ancillary plants associated with cultivation systems. 450 Monocultures are typical in conventional Western farming, but are unknown within many 451 tropical systems, where complex polycultures, often involving many perennial plants, are 452 practised. In some cases, long-established forms of arboriculture/forest management produce 453 economically useful plants (Hunt and Rabett, 2014). Many of these systems are threatened by 454 logging and mineral extraction and investigation is urgently necessary to identify their 455 palynological signature.
- 456

When it comes to the identification of key subsistence plants within anthropogenically-modified plant communities, then palynology is unlikely to be as precise as macrofossil

analysis (Birks and Birks, 2000; Dickson and Dickson, 2000; Bosi et al., 2015). The

460 determination of Cerealia pollen grains especially remains a contested topic (Edwards and

Hirons, 1984; Göransson, 1986; Edwards, 1989; Poska and Saarse, 2006; Behre, 2007;

Brown, 2007; Tinner et al., 2007), but there is no doubting that the recording of cereal-type

463 pollen grains has raised many questions, some of which have been verified by archaeobotany

464 (Church et al., 2013; Edwards, 2014; Henriksen, 2014). Pollen genetics may eventually assist

in resolving debates and uncertainties, as well as revealing new research horizons.

466 Meanwhile, just as it has done since the early days of palynology (Firbas, 1937; Grohne,

467 1957; Beug, 1961, 2004; Andersen and Bertelsen, 1972. Andersen, 1979; Köhler and

Lange, 1979), advances in the identification of cereal – morphological, statistical and

469 methodological – continue (Edwards and McIntosh, 1988; Edwards et al., 2005b; Tweddle et

470 al., 2005; Joly et al., 2007; López-Merino et al., 2015), while approaches being developed for

471 Poaceae differentiation may also assist in this (Mander et al., 2013, 2014).

472

473 Moving beyond cereals, uncovering evidence for the cultivation of plants through pollen 474 analysis continues to prove difficult in many cases due to the restricted level of taxonomic 475 precision which can be achieved through routine counting using a transmitted-light 476 microscope. A fundamental problem is the separation of the pollen of crop plants from that of 477 other species within the same genus or family where these include several taxa that inhabit 478 different natural and cultural environments (the Fabaceae being a case in point). In addition, 479 of those cultivated plants which can be confidently identified (e.g. Fagopyrum [buckwheats], 480 *Linum usitatissimum* [flax], *Vicia faba* [broad bean]), many are low pollen producers (Behre, 481 1981) and this further reduces their visibility in the palynological record. Recent advances 482 have been made, however, with the detection of woodland management techniques. For 483 example, modern pollen-vegetation studies in British woodlands have demonstrated that 484 pollen production for *Corylus avellana* (hazel) is significantly higher in the early years after 485 coppicing (as has long been surmised), yet flowering of *Alnus glutinosa* (alder) and *Tilia* 486 cordata (lime) is supressed under the same conditions (Waller et al., 2012). In the tropical 487 Americas, methodological developments in the concentration of pollen of important cultigens 488 (e.g. *Mahinot esculenta* [manioc], *Ipomoea batatas* [sweet potato] and *Zea mays* [maize]) 489 have made recognition of cultivation more reliable. Large pollen types (>53 microns) that are 490 typical of cultivars are separated from the rest of the pollen sample using an additional 491 sieving stage (Whitney et al., 2012), and then identified through rapid scanning of the coarser 492 fraction, whilst the fine fraction is counted as usual. Major advances in the identification of 493 pre-Columbian agriculture in the Amazonian basin have resulted through the enhanced ability 494 to identify the key crops from a combined palynological and phytolith approach, from both 495 archaeological sites and adjacent wetlands (Mayle and Iriate, 2014; Whitney et al., 2014).

496

497 **6. Envoi**

498

499 As we approach the centenary of Lennart von Post's public demonstration of the utility of 500 pollen analysis (von Post, 1916; Manten, 1967), it is instructive to reflect upon several key 501 issues of relevance to anthropogenic palynology as much as to the parent discipline. Once the 502 field equipment and basic laboratory infrastructure are in place, it is a relatively low-cost 503 science, dependent largely on associated fieldwork funding. By the same token, its best 504 practitioners need to be highly skilled as taxonomists and as ecologists in the widest sense 505 (embracing plant, human and landscape ecology). Apart from obvious collaborations with 506 archaeologists and those working in allied environmental disciplines, palynologists,

507 508 509	increasingly, must either be adept at, or able to join forces with statisticians and modellers. If they have not come up through the ranks of empirically-based palynology, such valued co- workers may not be especially knowledgeable concerning the strengths and weaknesses of
510	palaeoecology, and this puts the onus on the palynologist to be especially vigilant and not to
511 512	become unreasonably transported by the 'wonders' of ungrounded data manipulation.
512	Back in 1967, limnologist Ed Deevey observed (p. 65):
514	Back in 1967, initiologist La Deevey observed (p. 65).
515	Von Post's simple idea, that a series of changes in pollen proportions
516	in accumulating peat was a four-dimensional look at vegetation, must
517	rank with the double helix as one of the most productive suggestions
518	of modern times.
519	
520	It seems to us that there has been no diminution in the quantity, nor, arguably, the quality of
521	output within the field. We may have concerns about the ability of palynologists and research
522	colleagues to be fully cognizant with the explosion of literature, but these may be the
523	perpetual worries of middle- and late-career academics.
524	
525	The archaeologist Stig Welinder (1988, p. 129) commented somewhat forlornly that:
526	
527	Pollen analysis is a science fascinatingly devoid of epistemological
528	theory compared to modern archaeology.
529	
530	- but we would adopt a more positive perspective. After all, the purpose of archaeological
531	science might be seen as the use of science to inform archaeological enquiry, and this is most
532	usefully based in reality, however determined, prior to the use of derived information in the
533	service of advanced conjecture, theory, quantification or modelling. For its part,
534	palynological modelling, anthropogenic or otherwise, provides a fresh lens through which to
535	view and test both palynological concepts and inferences and, by extension, to inform
536	archaeological discovery and imagination.
537	
538	
539	Acknowledgements

540	
541	We are delighted to share in this celebration of Richard Klein's contributions to this journal
542	and the discipline of archaeology. Such studies as Quaternary Extinctions: a Prehistoric
543	Revolution (1989), The Human Career: Human Biological and Cultural Origins (1999) and
544	The Dawn of Human Culture (2002) speak to us as palaeoecologists as much as they speak to
545	archaeological science and to archaeology more broadly. We are also happy to acknowledge
546	the support of two anonymous referees.
547	
548	
549	References
550	
551	Andersen, S.T., 1970. The relative pollen productivity and pollen representation of North
552	European trees, and correction factors for tree pollen spectra. Danm. geol. Unders., Series
553	II, 96, 1–99.
554	
555	Andersen, S.T., 1979. Identification of wild grass and cereal pollen. Danmarks Geol
556	Undersøgelse, Arbog, 1978, 69–92.
557	
558	Andersen ST, Bertelsen F., 1972. Scanning electron microscope studies of pollen of cereals
559	and other grasses. Grana 12, 79–86.
560	
561	Baker, A.G., Bhagwat, S.A., Willis, K.J., 2013. Do dung fungal spores make a good proxy
562	for past distribution of large herbivores? Quat. Sci. Rev. 62, 21-31.
563	
564	Bakker, J.A., Groenman-van Waateringe, W., 1988. Megaliths, soils and vegetation on the
565	Drenthe Plateau, in: Groenman-van Waateringe, W., Robinson, M. (Eds.), Man-made Soils.
566	British Archaeological Reports, International Series 410, Oxford, pp. 143-181.
567	
568	Behre, KE., 1981. The interpretation of anthropogenic indicators in pollen diagrams. Pollen
569	Spores 23, 225–245.
570	
571	Behre, KE. (Ed.), 1986. Anthropogenic Indicators in Pollen Diagrams. A.A. Balkema,
572	Rotterdam.
573	

574	Behre, KE., 2007. Evidence for Mesolithic agriculture in and around central Europe? Veg.
575	Hist. Archaeobot. 16, 203–219
576	
577	Bell, M., Walker, M.J.C., 2004. Late Quaternary Environmental Change: Physical and
578	Human Perspectives. Routledge, London.
579	
580	Benediktsson, J. (Ed.), 1968. Íslendingabók. Landnámabók (Book of Icelanders, Book of
581	Settlements). Íslenzk fornrit 1. Hið íslenzka fornritafélag, Reykjavík.
582	
583	Beug, HJ. (1961). Leitfaden der Pollenbestimmung. Gustav Fischer Verlag, Stuttgart.
584	
585	Beug, HJ. (2004). Leitfaden der Pollenbestimmung für Mitteleuropa und angrenzende
586	Gebiete. Verlag, Munich.
587	
588	Birks, H.H., Birks, H.J.B., 2000. Future uses of pollen analysis must include plant
589	macrofossils. J Biogeogr 27, 31–35.
590	
591	Birks, H.H., Birks, H.J.B., Kaland, P.E., Moe, D. (Eds.), 1988. The Cultural Landscape -
592	Past, Present and Future. Cambridge, Cambridge University Press.
593	
594	Bosi, G., Benatti, A., Rinaldi, R., Dallai, D., Santini, C., Carbognani, M., Tomaselli, M.,
595	Bandini Mazzanti, M., 2015. The memory of water: Archaeobotanical evidence of wetland
596	plants from Modena (Emilia-Romagna, northern Italy) and palaeoecological remarks. Plant
597	Biosystems, dx.doi.org/10.1080/11263504.2014.998310
598	
599	Blackford, J.J., Innes, J.B., 2006. Linking current environments and processes to fungal spore
600	assemblages: surface NPM data from woodland environments. Rev. Palaeobot. Palynol. 141,
601	179–187.
602	
603	Bottema, S., 1975. The interpretation of pollen spectra from prehistoric settlements (with
604	special attention to Liguliflorae). Palaeohistoria 17, 17-35.
605	
606	Bradshaw, R. (2007) Stand-scale palynology, in: Elias, S.A. (Ed.), Encyclopaedia of
607	Quaternary Science. Elsevier, London, pp. 2535–2543.

609	Bradshaw, R.H.W., Sykes, M.T., 2014. Ecosystem Dynamics: from the Past to the Future.
610	Wiley, Chichester.
611	
612	Broström, A., Nielsen, AB., Gaillard, MJ., Hjelle, K., Mazier, F., Binney, H., Bunting, M
613	J., Fyfe, R.M., Meltsov, V., Poska, A., Räsänen, S., Soepboer, W., Stedingk, H., Suutari, H.,
614	Sugita, S., 2008. Pollen productivity estimates – the key to landscape reconstructions. Veg.
615	Hist. Archaeobot. 17, 461–478.
616	
617	Brown, A., 2007. Dating the onset of cereal cultivation in Britain and Ireland: the evidence
618	from charred cereal grains. Antiquity 81, 1042–1052.
619	
620	Brown, A., Bradley, R.J., Goldhahn, J., Nord, J., Skoglund, P., Yendell, V., 2011. The
621	environmental context of a prehistoric rock carving on the Bjäre Peninsula, Scania, southern
622	Sweden. J. Archaeol. Sci. 38, 746–752.
623	
624	Brush, G.S., Brush, L.M.Jr., 1972. Transport of pollen in a sediment-laden channel: a
625	laboratory study. Am. J. Sci. 272, 359-381.
626	
627	Buckland, P.C., Edwards, K.J., Panagiotakopulu, E., Schofield, J.E., 2009. Palaeoecological
628	and historical evidence for manuring and irrigation at Garðar (Igaliku), Norse Eastern
629	Settlement, Greenland. Holocene 19, 105-116.
630	
631	Buckland, P.C., Edwards, K.J., Sadler, J.P., Dinnin, M.D., 1998. Late Holocene insect faunas
632	from Mykines, Faroe Islands, with observations on associated pollen and early settlement
633	records. Froðskaparrit 46, 287–296.
634	
635	Bunting, M.J., Gaillard, M.J., Sugita, S., Middleton, R., Bröstrom, A., 2004. Vegetation
636	structure and pollen source area. Holocene 14, 651–660.
637	
638	Bunting, M.J., Middleton, R., 2009. Equifinality and uncertainty in the interpretation of
639	pollen data: the Multiple Scenario Approach to reconstruction of past vegetation mosaics.
640	Holocene 19, 799–803.

- 642 Bunting, M.J., Schofield, J.E., Edwards, K.J., 2013. Estimates of relative pollen productivity
- 643 (RPP) for selected taxa from southern Greenland: a pragmatic solution. Review of
- 644 Palaeobotany and Palynology 190, 66–74.
- 645
- 646 Bunting, M.J., Tipping, R., 2000. Sorting dross from data: possible indicators of post-
- 647 depositional assemblage biasing in archaeological palynology. In: Bailey, G., Charles, R.,
- 648 Winder, N. (Eds.), Human Ecodynamics. Symposia of the Association for Environmental
- 649 Archaeology No. 19. Oxbow Books, Oxford, pp. 63–69.
- 650
- 651 Caseldine, C.J., Fyfe, R.M., 2006. A modelling approach to locating and characterising elm
- decline/landnam clearances. Quat. Sci. Rev. 25, 632–644.
- 653
- 654 Caseldine, C.J., Fyfe, R.M., Hjelle, K., 2008. Pollen modelling, palaeoecology and
- archaeology virtualisation and/or visualisation of the past? Veg. Hist. Archaeobot. 17, 543–
 549.
- 657
- 658 Church, M.J., Arge, S.V., Edwards, K.J., Ascough, P.L., Bond, J.M., Cook, G.T., Dockrill,
- 659 S.J., Dugmore, A.J., McGovern, T.H., Nesbitt, C., Simpson, I.A., 2013. The Vikings were not
- the first colonizers of the Faroe Islands. Quat. Sci. Rev. 77, 228–232.
- 661
- 662 Coles, G.M., Gilbertson, D.D., 1994. The airfall-pollen budget of archaeologically important
- caves: Creswell Crags, England. J. Archaeol. Sci. 21, 6, 735–55.
- 664
- 665 Coles, G.M., Gilbertson, D.D., Hunt, C.O., Jenkinson, R.D.S., 1989. Taphonomy and the
- palynology of cave deposits. Cave Sci. 16, 3, 83–9.
- 667
- 668 Cugny, C., Mazier, F., Galop, D., 2010. Modern and fossil non-pollen palynomorphs from
- the Basque mountains (western Pyrenees, France): the use of coprophilous fungi to
- 670 reconstruct pastoral activity. Veg. Hist. Archaeobot. 19, 391–408.
- 671
- Cui, Q.Y., Gaillard, M.-J., Lemdahl, G., Sugita, S., Greisman, A., Jacobson, G.L., Olsson, F.,
- 673 2013. The role of tree composition in Holocene fire history of the hemiboreal and southern
- 674 boreal zones of southern Sweden, as revealed by the application of the Landscape

675	Reconstruction Algorithm: Implications for biodiversity and climate-change issues. Holocene
676	23, 1747–1763.
677	
678	D'Anjou, R.M., Bradley, R.S., Balascio, N.L., Finkelstein, D.B., 2012. Climate impact on
679	human settlement and agricultural activities in northern Norway revealed through sediment
680	biogeochemistry. PNAS 109, 20332-20337.
681	
682	Davidson, D.A., Carter, S., Boag, B., Long, D., Tipping, R., Tyler, A., 1999. Analysis of
683	pollen in soils: processes of incorporation and redistribution of pollen in five soil profile
684	types. Soil Biol. Biochem. 31, 643–653.
685	
686	Davis, B.A.S., Collins, P.M., Kaplan, J.O., 2015. The age and post-glacial development of
687	the modern European vegetation: a plant functional approach based on pollen data. Veg. Hist.
688	Archaeobot. 24, 303–317.
689	
690	Davis, M.B., 1963. On the theory of pollen analysis. Am. J. Sci. 261, 897–912.
691	
692	Deevey, E., 1967. Introduction, in: Martin, P.S., Wright, H.E. (Eds), Pleistocene Extinctions.
693	New Haven, Yale University Press, pp. 63–72.
694	
695	Dickson, C., Dickson, J.H., 2000. Plants & People in Ancient Scotland. Tempus, London
696	
697	Dimbleby, G.W., 1957. Pollen analysis of terrestrial soils. New Phytol. 56, 12-28.
698	
699	Dimbleby, G.W., 1961a. Soil pollen analysis. J. Soil Sci. 12, 1–11.
700	
701	Dimbleby, G.W., 1961b. Transported material in the soil profile. J. Soil Sci. 12, 12–22.
702	
703	Dimbleby, G.W., 1962. The Development of British Heathlands and their Soils. Clarendon
704	Press, Oxford.
705	
706	Dimbleby, G.W., 1985. The Palynology of Archaeological Sites. Academic Press, London.

708	Dimbleby, G.W. and Evans, J.G., 1974. Pollen and land-snail analysis of calcareous soils. J.
709	Archaeol. Sci. 1, 117–133.
710	
711	Diot, MF., 1991. Apport et conservation sporo-pollinique dans les grottes: relation avec la
712	frequentation humaine et animale, in Archeologie Experimentale. Tome 2 – La Terre.
713	Editions Errance, Paris, pp. 236–45.
714	
715	Donaldson, M.P., Edwards, K.J., Meharg, A.A., Deacon, C., Davidson, D.A., 2009. Land use
716	history of Village Bay, Hirta, St Kilda World Heritage Site: a palynological investigation of
717	plaggen soils. Rev. Palaeobot. Palynol. 153, 46-61.
718	
719	Duffin, K., Bunting, M.J., 2008. Relative pollen productivity and fall speed estimates for
720	southern African savanna taxa. Veg. Hist. Archaeobot. 17, 507–525.
721	
722	Dugmore, A.J., Church, M.J., Buckland, P.C., Edwards, K.J., Lawson, I., McGovern, T.H.,
723	Panagiotakopulu, E., Simpson, I.A., Skidmore, P., Sveinbjarnardóttir, G., 2005. The Norse
724	landnám on the North Atlantic islands: an environmental impact assessment. Polar Rec. 41,
725	21–37.
726	
727	Edwards, K.J., 1983. Multiple profile studies and pollen variability. Prog. Phys. Geogr. 7,
728	587–609.
729	
730	Edwards, K.J., 2014. Early farming, pollen and landscape impacts from northern Europe to
731	the North Atlantic: conundrums. In Gulløv, H.C. (ed.), Northern Worlds – Landscapes,
732	Interactions and Dynamics.: PNM, Publications from the National Museum Studies in
733	Archaeology & History vol. 22, Copenhagen, pp. 189–201.
734	
735	Edwards, K.J., 1989. The cereal pollen record and early agriculture, in Milles, A., Williams,
736	D., Gardner, N. (Eds.), The Beginnings of Agriculture. British Archaeological Reports,
737	International Series, Oxford, pp. 113–135.
738	
739	Edwards, K.J., 1993. Models of mid-Holocene forest farming in northwest Europe, in:
740	Chambers, F.M. (Ed.), Climate Change and Human Impact on the Landscape. Chapman and
741	Hall, London, pp. 133–145.

743	Edwards, K.J., 2009. The development and historiography of pollen studies in the Mesolithic
744	of the Scottish islands, in: McCartan, S., Schulting, R., Warren G., Woodman, P. (Eds.),
745	Mesolithic Horizons: Papers Presented at the Seventh International Conference on the
746	Mesolithic in Europe, Belfast 2005, vol. 2. Oxbow Books, Oxford, pp. 900-906.
747	
748	Edwards, K.J., 2014. Early farming, pollen and landscape impacts from northern Europe to
749	the North Atlantic: conundrums, in: Gulløv, H.C. (Ed.), Northern Worlds – Landscapes,
750	Interactions and Dynamics. PNM, Publications from the National Museum Studies in
751	Archaeology & History vol. 22, Copenhagen, pp. 189-201.
752	
753	Edwards, K.J., Borthwick, D., Cook, G., Dugmore, A.J., Mairs, K-A., Church, M.J.,
754	Simpson, I.A., Adderley, W.P., 2005a. A hypothesis-based approach to landscape change in
755	Suðeroy, Faroe Islands. Hum. Ecol. 33, 621–650.
756	
757	Edwards, K.J., Erlendsson, E., Schofield, J.E., 2011a. Is there a Norse 'footprint' in North
758	Atlantic pollen records?, in: Sigmundsson, S., Holt, A., Sigurðsson, G., Ólafsson, G.,
759	Vésteinsson, O. (Eds.), Viking Settlements and Society: Papers from the Sixteenth Viking
760	Congress, Reykjavík and Reykholt, 16-23 August 2009. Hið íslenska fornleifafélag and
761	University of Iceland Press, Reykjavík, pp. 65–82.
762	
763	Edwards, K.J., Hirons, K.R., 1984. Cereal grains in pre-elm decline deposits: implications for
764	the earliest agriculture in Britain and Ireland. J. Archaeol. Sci. 11, 71-80.
765	
766	Edwards, K.J., MacDonald, G.M., 1991. Holocene palynology: II Human influence and
767	vegetation change Progr. Phys. Geogr. 15, 364-391.
768	
769	Edwards, K.J., McIntosh, C.J., 1988. Improving the detection rate of cereal-type pollen grains
770	from Ulmus decline and earlier deposits from Scotland. Pollen Spores 30, 179-188.
771	
772	Edwards, K.J., Schofield, J.E., Kirby, J.R., Cook., G.T., 2011b. Problematic but promising
773	ponds? Palaeoenviromental evidence from the Norse Eastern Settlement of Greenland. J.
774	Quat. Sci. 26, 854–865.

776	Edwards, K.J, Schofield, J.E., Mauquoy, D., 2008. High resolution paleoenvironmental and
777	chronological investigations of Norse landnám at Tasiusaq, Eastern Settlement, Greenland.
778	Quat. Res. 69, 1–15.
779	
780	Edwards, K.J., Whittington, G., 1998. Soil pollen beneath the Cleaven Dyke, in: Barclay, G.,
781	Maxwell, G.S. The Cleaven Dyke and Littleour: Monuments in the Neolithic of Tayside.
782	Society of Antiquaries of Scotland Monograph No. 13, Edinburgh, pp. 42-46.
783	
784	Edwards, K.J., Whittington, G., Robinson, M., Richter, D., 2005b. Palaeoenvironments, the
785	archaeological record and cereal pollen detection at Clickimin, Shetland. J. Archaeol. Sci. 32,
786	1741–1756.
787	
788	Einarsson, T., 1963. Pollen-analytical studies on the vegetation and climate history of Iceland
789	in late and post-glacial times, in: Love, A., Love, D. (Eds.), North Atlantic Biota and their
790	History. Macmillan, New York, pp. 355–365.
791	
792	Erlendsson, E., Edwards, K.J., Buckland, P.C., 2009. Vegetational response to human
793	colonisation of the coastal and volcanic environments of Ketilsstaðir, southern Iceland. Quat.
794	Res. 72, 174–187.
795	
796	Fægri, K., 1944. On the introduction of agriculture in Western Norway. Geol. Foren. Stock.
797	For 66, 449–462.
798	
799	Fægri, K., Kaland, P.E., Krzywinski, K., (1989). Textbook of Pollen Analysis, 4 th ed. John
800	Wiley & Sons, Chichester.
801	
802	Fall, P., 1987. Pollen taphonomy in a canyon stream. Quat. Res. 28, 3, 393-406.
803	
804	Feeser, I., O'Connell, M., 2010. Late Holocene land-use and vegetation dynamics in an
805	upland karst region based on pollen and coprophilous fungal spore analyses: an example from
806	the Burren, western Ireland. Veg. Hist. Archaeobot. 19, 409-426.
807	
808	Firbas, F., 1937. Der Pollenanalytysche Nachweis des Getreidebaus. Z. Bot. 31, 447–78.
809	

810	Fredskild, B., 1973. Studies in the vegetational history of Greenland. Medd. Grønl. 198, 1–
811	245.
812	
813	Fredskild, B., 1988. Agriculture in a marginal area – south Greenland from the Norse
814	landnám (985 A.D.) to the present (1985 A.D.), in: Birks, H.H., Birks, H.J.B., Kaland, P.E.,
815	Moe, D. (Eds.), The Cultural Landscape – Past, Present and Future. Cambridge University
816	Press, Cambridge, pp. 381–93.
817	
818	Fredh, D., Broström, A., Zillen, L., Mazier, F., Rundgren, M., Lagerås, P., 2012. Floristic
819	diversity in the transition from traditional to modern land-use in southern Sweden A.D. 1800-
820	2008. Veg. Hist. Archaeobot. 21, 439–452.
821	
822	Fyfe, R.M., 2006. GIS and the application of a model of pollen deposition and dispersal: a
823	new approach to testing landscape hypotheses using the POLLANDCAL models. J.
824	Archaeol. Sci. 33, 483–493.
825	
826	Fyfe, R.M., Caseldine, C., Gillings, M. 2010. Pushing the boundaries of data? Issues in the
827	construction of rich visual past landscapes. Quat. Int. 220, 153-159.
828	
829	Fyfe, R.M., de Beaulieu, J.L., Binney, H., Bradshaw, R.H.W., Brewer, S., Le Flao, A.,
830	Finsinger, W., Gaillard, M-J., Giesecke, T., Gil-Romera, G., Grimm, E.C., Huntley, B.,
831	Kunes, P., Kühl, N., Leydet, M., Lotter, A.F., Tarasov, P.E., Tonkov, S., 2009. The European
832	pollen database: past efforts and current activities. Veg. Hist. Archaeobot. 18, 417-424.
833	
834	Fyfe, R.M., Twiddle, C., Sugita, S., Gaillard, M.J. Barratt, P., Caseldine, C., Dodson, J.,
835	Edwards, K.J., Farrell, M., Froyd, C., Grant, M.J., Huckerby, E., Innes, J.B., Shaw, H.,
836	Waller, M., 2013. The Holocene vegetation cover of Britain and Ireland: overcoming
837	problems of scale and discerning patterns of openness. Quat. Sci. Rev. 73, 132-148.
838	
839	Fyfe, R.M., Woodbridge, J., Roberts, C.N., 2014. From forest to farmland: pollen-inferred
840	land cover change across Europe using the pseudobiomization approach. Glob. Change Biol.,
841	doi: 10.1111/gcb.12776

- Gaillard, M-J., Sugita, S., Bunting, M.J., Middleton, R., Bröstrom, A., Caseldine, C.,
- Giesecke, T., Hellman, S.E.V., Hicks, S., Hjelle, K., Langdon, C., Nielson, A-B., Poska, A.,
- von Stedingk, H., Veski, S., POLLANDCAL members, 2008. The use of modelling and
- simulation approach in reconstructing past landscapes from fossil pollen data: a review and
- results from the POLLANDCAL network. Veg. Hist. Archaeobot. 17, 419–443.
- 848
- 849 Genty, D., Diot M.F., O'Yl, W., 2001. Sources of pollen in stalactite drip water in two caves
- in southwest France. Cave Karst Sci. 28, 2, 59–66.
- 851
- 852 Giguet-Covex, C., Pansu, J., Arnaud, F., Rey, P.-J., Griggo, C., Gielly, L., Domaizon, I.,
- 853 Coissac, E., David, F., Choler, P., Poulenard, J., Taberlet, P., 2014. Long livestock farming
- history and human landscape shaping revealed by lake sediment DNA. Nature
- 855 Communications 5, 4211, doi: 10.1038/ncomms4211
- 856
- Godwin, H., 1944. Age and origin of the 'Breckland' heaths of East Anglia. Nature, 154, 6–
 10.
- 859
- Göransson, H. 1986. Man and the forests of nemoral broad-leaved trees during the StoneAge. Striae 24, 145–152.
- 862
- Gregory, R.A., Murphy, E.M., Church, M.J., Edwards, K.J., Guttmann, E.B., Simpson,
 D.D.A., 2005. Archaeological evidence for the first Mesolithic occupation of the Western
- 865 Isles of Scotland. Holocene 15, 944–950.
- 866
- Greig, J.R.A., 1981 The interpretation of pollen spectra from urban archaeological deposits,
- in: Hall, R.A., Kenward, H.K. (Eds.), Environmental Archaeology in the Urban Context
- 869 Council for British Archaeology Research Report 43, London, pp. 47–65.
- 870
- 871 Greig, J.R.A., Turner, J., 1974. Some pollen diagrams from Greece and their archaeological
- significance. J. Archaeol. Sci. 1, 177–194.
- 873
- 874 Groenman-van Waateringe, W., 1992. Palynology and archaeology: the history of a plaggen
- soil from the Veluwe, The Netherlands. Rev. Palaeobot. Palynol. 73, 87-98.
- 876

877	Groenman-van Waateringe, W., 2011. The Iceman's last days - the testimony of Ostrya
878	carpinifolia. Antiquity 85, 434–440.
879	
880	Grohne, U., 1957. Die Bedeutung des Phasenkrontrastsverfahrens für die Pollenanalyse,
881	dargelegt am Beispiel der Gramineenpollen vom Getreidetyp. Photographie und Forschung 7,
882	237–248.
883	
884	Hall, S.A., 1981. Deteriorated pollen grains and the interpretation of Quaternary pollen
885	diagrams. Rev. Palaeobot. Palynol. 32, 193–206.
886	
887	Hallsdóttir, M. 1987. Pollen analytical studies of human influence on vegetation in relation to
888	the Landnám tephra layer in southwest Iceland. Lundqua Thesis 18, Lund University, Lund.
889	
890	Hannon, G.E., Bradshaw, R.H.W., Bradshaw, E.G. Snowball, I., Wastegard, S., 2005.
891	Climatic change and human settlement as drivers of late Holocene vegetation change
892	in the Faroe Islands. Holocene 15, 639–647.
893	
894	Havinga, A.J. 1967. Palynology and pollen preservation. Rev. Palaeobot. Palynol. 2, 81–96.
895	
896	Hellman, S., Gaillard, M.J., Broström, A., Sugita, S., 2008. The REVEALS model, a new
897	tool to estimate past regional plant abundance from pollen data in large lakes: validation in
898	southern Sweden. J. Quat. Sci. 23, 21–42.
899	
900	Henriksen, P.S., 2014. Norse agriculture in Greenland – farming at the northern frontier, in:
901	Gulløv, H.C. (Ed.), Northern Worlds – Landscapes, Interactions and Dynamics. PNM,
902	Publications from the National Museum Studies in Archaeology & History vol. 22,
903	Copenhagen, pp. 423–431.
904	
905	Herrera, L.F., Urrego, L.E. 1996. Atlas de polen de plantas útiles y cultivadas de la Amazonia
906	columbiana. Tropenbos, Columbia: Estudios en la Amazonia columbiana 11.
907	
908	Holt, K.A., Bennett, K.D., 2014. Principles and methods for automated palynology. New
909	Phytol. 203, 735–742.

911	Hultberg, T., Gaillard, MJ., Grundmann, B., Lindbladh, M. 2015. Reconstruction of past
912	landscape openness using the Landscape Reconstruction Algorithm (LRA) applied on three
913	local pollen sites in a southern Swedish biodiversity hotspot. Veg. Hist. Archaeobot. 24, 253-
914	266.
915	
916	Hunt, C. O., 1994. Palynomorph taphonomy in the fluvial environment: an example from the
917	Palaeolithic site at High Lodge, Mildenhall, UK., in Davis, O. K. (Ed.), Aspects of
918	Archaeological Palynology: Methodology and Applications. American Association of
919	Stratigraphic Palynologists Contributions Series, 29, 115–126.
920	
921	Hunt, C., 1998. Palynology of the Barnham Sequence, in: Ashton, N. A., Lewis, S. G.,
922	Parfitt, S. (Eds.), Excavations at the Lower Palaeolithic Site at East Farm, Barnham, Suffolk
923	1993-4. British Museum Occasional Publications 125, London, pp. 153–163.
924	
925	Hunt, C.O., Coles, G.M., 1988. The application of palynofacies analysis to geoarchaeology,
926	in: Slater E.A., Tate, J.O. (Eds.), Science and Archaeology. British Archaeological Reports,
927	British Series 196, Oxford, pp. 473–84.
928	
929	Hunt, C. O., Gilbertson, D. D., Rushworth, G., 2007b. Modern humans in Sarawak,
930	Malaysian Borneo, during Oxygen Isotope Stage 3: palaeoenvironmental evidence from the
931	Great Cave of Niah. J. Archaeol. Sci. 34, 1953–1969.
932	
933	Hunt, C.O., Rabett, R.J., 2014. Holocene landscape intervention and plant food production
934	strategies in island and mainland Southeast Asia. J. Archaeol. Sci. 51, 22-33.
935	
936	Hunt, C.O., Rushworth, G., 2005. Pollen taphonomy and airfall sedimentation in a tropical
937	cave: the West Mouth of The Great Cave of Niah in Sarawak, Malaysian Borneo. J.
938	Archaeol. Sci. 32, 465–73.
939	
940	Hunt, C. O., Rushworth, G., Dykes, A. P., 2007a. UV-fluorescence microscopy and the
941	coherence of pollen assemblages in environmental archaeology and Quaternary geology. J.
942	Archaeol. Sci. 34, 562–571.
943	

944	Hunt, C.	O.,	Rushworth,	G.,	Gilbertson,	D.	D.,	Mattingley,	D.	J.,	2001.	Romano-Libyan	n
		,		,	,					2			

- dryland animal husbandry and landscape: pollen and palynofacies analyses of coprolites from
- a farm in the Wadi el-Amud, Tripolitania. J. Archaeol. Sci. 28, 351–363.
- 947
- ⁹⁴⁸ Ibbetson, H., 2011. Landscape Change in the Luddenden Valley, Halifax. Unpublished Ph.D.
- 949 thesis, Queen's University Belfast.
- 950
- Innes, J.B., Blackford, J.J., Simmons, I.G, 2004. Testing the integrity of fine spatial
- 952 resolution palaeoecological records: microcharcoal data from near-duplicate peat profiles
- from the North York Moors, UK. Palaeogeography, Palaeoclimatology, Palaeoecology 214,
- 954

295-307.

- 955
- Iversen, J., 1941. Landnam i Danmarks Stenalder. Land occupation in Denmark's Stone Age.
 Danm. geol. Unders., Series II, 66, 1–65.
- 958
- Jacobson, G.L., Bradshaw, R.H.W., 1981. The selection of sites for palaeovegetationalstudies. Quat. Res. 16, 80–96.
- 961
- Jóhansen, J., 1971. A palaeobotanical study indicating a Previking settlement in Tjornuvik,
 Faroe Islands. Fróðskaparrit 19, 147–157.
- 964
- Jóhansen, J., 1979. Cereal cultivation in Mykines, Faroe Islands AD 600. Danm. geol. Årbog
 1978, 93–103.
- 967
- Joly, C., Barillé, L., Barreau, M., Mancheron, A., Visset, L., 2007. Grain and annulus
- diameter as criteria for distinguishing pollen grains of cereals from wild grasses. Rev.
- 970 Palaeobot. Palynol. 146, 221–233.

971

Kelso, G.K., 1994. Pollen percolation rates in Euroamerican-era cultural deposits in the
Northeastern United States. Journal of Archaeological Science 21, 481–488.

- 875 Köhler E, Lange E., 1979 A contribution to distinguishing cereal from wild grass pollen
- **976** grains by LM and SEM. Grana 18, 133–140.
- 977

978	Lawson, I.T., Gathorne-Hardy, F.J., Church, M.J., Newton, A.J., Edwards, K.J., Dugmore,
979	A.J., Einarsson, Á., 2007. Environmental impacts of the Norse settlement:
980	palaeoenvironmental data from Mývatnssveit, northern Iceland. Boreas 36, 1–19.
981	
982	Lebreton, V., Messager, E., Marquer, L., Renault-Miskovsky, J., 2010. A neotaphonomic
983	experiment in pollen oxidation and its implications for archaeopalynology. Rev. Palaeobot.
984	Palynol. 162, 29–38.
985	
986	Lechterbeck, J., Edinborough, K., Kerig, T., Fyfe, R., Roberts, N. and Shennan, S., 2014. Is
987	Neolithic land use correlated with demography? An evaluation of pollen derived land cover
988	and radiocarbon inferred demographic change from central Europe. Holocene 24, 1297–1307
989	
990	Ledger, P.M., Edwards, K., Schofield, J.E., 2014. A multiple profile approach to the
991	Palynological reconstruction of Norse landscapes in Greenland's Eastern Settlement. Quat.
992	Res. 82, 22–37.
993	
994	Ledger, P.M., Edwards, K.J., Schofield, J.E., 2015. Taphonomy or signal sensitivity in
995	palaeoecological investigations in Vatnahverfi, southern Greenland? Boreas 44, 197-215.
996	
997	Linseele, V., Riemer, H., Baeten, J., de Vos, D., Marinova, E., Ottoni. C., 2013. Species
998	identification of archaeological dung remains: a critical review of potential methods. Env.
999	Archaeol. 18, 5–17.
1000	
1001	López-Merino, L., Leroy, S.A.G., Haldorsen, S., Heun, M., Reynolds, A., 2015. Can Triticum
1002	urartu (Poaceae) be identified by pollen analysis? Implications for detecting the ancestor of
1003	the extinct two-grained einkorn-like wheat. Bot. J. Linn. Soc. 177, 278-289.
1004	
1005	Mander, L., Baker, S.J., Belcher, C.M., Haselhorst, D.S., Rodriguez, J., Thorn, J.L., Tiwari,
1006	S., Urrego, D.H., Wesseln, C.J., Punyasena, S.W., 2014. Accuracy and consistency of grass
1007	pollen identification by human analysts using electron micrographs of surface ornamentation.
1008	Appl. Plant Sci. 8, 1400031
1009	

- 1010 Mander, L., Li, M., Fowlkes, C.C., Punyasena, S.W., 2013. Classification of grass pollen 1011 through the quantitative analysis of surface ornamentation and texture. Proc. R. Soc. B 280, 1012 20131905 1013 1014 Manten, A.A., 1967. Lennart von Post and the foundation of modern palynology. Rev. 1015 Palaeobot. Palynol. 1, 11–22. 1016 1017 Marquer, L., Gaillard, M.-J., Sugita, S., Trondman, A.-K., Mazier, F., Nielsen, A.B., Fyfe, 1018 R.M., Odgaard, B., Alenius, T., Birks, H.J.B., Bjune, A.E., Christiansen, J., Dodson, J., 1019 Edwards, K.J., Giesecke, T., Herzschuh, U., Kangur, M., Lorenz, S., Poska, A., Schult, M., 1020 Seppä, H., 2014. Holocene changes in vegetation composition in northern Europe: why 1021 pollen-based quantitative reconstructions matter? Quat. Sci. Rev. 90, 199-216 1022 1023 Mayle, F.E., Iriate, J., 2014. Integrated palaeoecology and archaeology – a powerful approach 1024 for understanding pre-Columbian Amazonia. J. Archaeol. Sci. 51, 54-64. 1025 1026 Meadows, M.E., 2014. Recent methodological advances in Quaternary palaeoecological 1027 proxies. Prog. Phys. Geogr. 38, 807-817. 1028 1029 Mercuri, A.M., 2008. Plant exploitation and ethnopalynological evidence from the Wadi 1030 Teshuinat area (Tadarat Acacus, Libyan Sahara). J. Archaeol. Sci. 35, 1619–1642. 1031 1032 Mercuri, M., Marignani, M., Sadori, L. 2015. Palaeoecology and long-term human impact in 1033 plant biology. Plant Biosystems, dx.doi.org/10.1080/11263504.2014.998309 1034 1035 Nielsen, A.B., Giesecke, T., Theuerkauf, M., Feeser, I., Behre, K.E., Beug, H.J., Chen, S.H., 1036 Christiansen, J., Döefler, W., Endtmann, E., Jahns, S., de Klerk, P., Kuhl, N., Latalowa, M., 1037 Odgaard, B.V., Rasmussen, P., Stockhom, J.R., Voigt, R., Wiethold, J., Wolters, S., 2012. 1038 Quantitative reconstructions of changes in regional openness in north-central Europe reveal 1039 new insights into old questions. Quat. Sci. Rev. 47, 131-149. 1040 1041 Nielsen, A.B., Odgaard, B., 2010. Quantitative landscape dynamics in Denmark through the 1042 last three millennia based on the Landscape Reconstruction Algorithm approach. Veg. Hist. 1043 Archaeobot. 19, 375-387.
 - 31

1045	O'Brien, C., Selby, K., Ruiz, Z., Brown, A., Dinnin, M., Caseldine, C., Langdon, P., Stuijts,
1046	I., 2005. A sediment-based multiproxy palaeoecological approach to the environmental
1047	archaeology of lake dwellings (Crannogs), Central Ireland. Holocene 15, 707-719.
1048	
1049	Parducci, L., Matetovici, I., Fontana, S., Bennett, k.D., Suyama, Y., Haile, J., Kjær, K.H.,
1050	Larsen, N.K., Drouzas, A.D., Willerslev, E., 2013. Molecular- and pollen-based vegetation
1051	analysis in lake sediments from central Scandinavia. Mol. Ecol. 22, 3511-3524.
1052	
1053	Patterson, W.A., III., Edwards, K.J., Maguire, D.N., 1987. Microscopic charcoal as a fossil
1054	indicator of fire. Quat. Sci. Rev. 6, 3–23.
1055	
1056	Poska, A., Saarse, L., 2006. New evidence of possible crop introduction to north-eastern
1057	Europe during the Stone Age. Cerealia pollen finds in connection with the Akali Neolithic
1058	settlement, East Estonia. Veg. Hist. Archaeobot. 15, 169–179.
1059	
1060	Prentice, I.C., 1985. Pollen representation, source area, and basin size: toward a unified
1061	theory of pollen analysis. Quat. Res. 23, 76–86.
1062	
1063	Prentice, I.C., Parsons, R.W., 1983. Maximum likelihood linear calibration of pollen spectra
1064	in terms of forest composition. Biometrics 39, 1051–1057.
1065	
1066	Raper, D., Bush, M., 2009. A test of Sporormiella representation as a predictor of
1067	megaherbivore presence and abundance. Quat. Res. 71, 490-496.
1068	
1069	Richardson, M.J., 2001. Diversity and occurrence of coprophilous fungi. Mycol. Res. 105,
1070	387–402.
1071	
1072	Rippon, S.J., Fyfe, R.M., Brown, A.G., 2006. Beyond villages and open fields: the origins
1073	and development of a historic landscape characterised by dispersed settlement in South West
1074	England. Medieval Archaeology 50, 31–70.
1075	
1076	Roberts, N., 2014. The Holocene: an Environmental History, 3 rd ed. Wiley-Blackwell,
1077	Chichester.

1079	Sadler, J.P., Skidmore, P., 1995. Introductions, extinctions or continuity? Faunal change in
1080	the North Atlantic islands, in: Butlin, R., Roberts, N. (Eds.), Human Impact and Adaptation:
1081	Ecological Relations in Historical Time. Blackwell, Oxford, pp. 206–225.
1082	
1083	Sadoria, L., Masia, A., Ricottaa, C., 2015. Climate-driven past fires in central Sicily. Plant
1084	Biosystems dx.doi.org/10.1080/11263504.2014.992996
1085	
1086	Sangster, A.G., Dale, H.M., 1961. A preliminary study of differential pollen grain
1087	preservation. Can. J. Bot. 39, 35-43.
1088	
1089	Sangster, A.G., Dale, H.M., 1964. Pollen grain preservation of underrepresented species in
1090	fossil spectra. Can. J. Bot. 42, 437-449.
1091	
1092	Schofield, J.E., Edwards, K.J., 2011. Grazing impacts and woodland management in
1093	Eriksfjord: Betula, coprophilous fungi, and the Norse settlement of Greenland. Veg. Hist.
1094	Archaeobot. 20, 181–197.
1095	
1096	Schofield, J.E., Edwards, K.J., Erlendsson, E., Ledger, P.M., 2013. Palynology supports 'Old
1097	Norse' introductions to the flora of Greenland. J. Biogeogr. 40, 1119–1130.
1098	
1099	Seddon A.W.R., Mackay, A.W., Baker, A.G., Birks, H.J.B., Breman, E., Buck, C.E., Ellis,
1100	E.C., Froyd, C.A., Gill, J.L., Gillson, L., Johnson, E.A., Jones, V.J., Juggins, S., Macias-
1101	Fauria, M., Mills, K., Morris, J.L., Nogués-Bravo, D., Punyasena, S.W., Roland, T.P.,
1102	Tanentzap, A.J., Willis, K.J., Aberhan, M., van Asperen, E.N., Austin, W.E.N., Battarbee,
1103	R.W., Bhagwat, S., Belanger, C.L., Bennett, K.D., Birks, H.H., Bronk Ramsey C., Brooks,
1104	S.J., de Bruyn, M., Butler, P.G., Chambers, F.M., Clarke, S.J., Davies, A.L., Dearing, J.A.,
1105	Ezard, T.H.G., Feurdean, A., Flower, R.J., Gell, P., Hausmann, S., Hogan, E.J., Hopkins,
1106	M.J., Jeffers, E.S., Korhola, A.A., Marchant, R., Kiefer, T., Lamentowicz, M., Larocque-
1107	Tobler, I., López-Merino, L., Liow, L.H., McGowan, S., Miller, J.H., Montoya, E., Morton
1108	O, Nogué, S., Onoufriou, C., Boush, L.P., Rodriguez-Sanchez, F., Rose, N.L., Sayer, C.D.,
1109	Shaw, H.E., Payne, R., Simpson, G., Sohar, K., Whitehouse, N.J., Williams, J.W.,
1110	Witkowski, A., 2014. Looking forward through the past: identification of 50 priority research
1111	questions for palaeoecology. J. Ecol. 102, 256–267.

1112	
1113	Segerström, U., 1991. Soil pollen analysis: an application for tracing ancient arable fields. J.
1114	Archaeol. Sci. 18, 165–175.
1115	
1116	Seppä, H., Bennett, K.D., 2003. Quaternary pollen analysis: recent progress in palaeoecology
1117	and palaeoclimatology. Progr. Phys. Geogr. 27, 548-579.
1118	
1119	Simpson, D. J., Hunt, C.O., 2009 Scoping the past human environment: a case study of pollen
1120	taphonomy at the Haua Fteah, Cyrenaica, Libya. Arch. Rev. Camb. 24, 27–46.
1121	
1122	Soepboer, W., Sugita, S., Lotter, A., 2010. Regional vegetation-cover changes on the Swiss
1123	Plateau during the past two millennia: a pollen-based reconstruction using the REVEALS
1124	model. Quat. Sci. Rev. 29, 272–483.
1125	
1126	Stedingk, H., Fyfe, R.M., 2009. The use of pollen analyses to reveal Holocene tree line
1127	dynamics – a modelling approach. Holocene 19, 273–283
1128	
1129	Sugita, S., 1994. Pollen representation of vegetation in Quaternary sediments: theory and
1130	method in patchy vegetation. J. Ecol. 82, 881-897.
1131	
1132	Sugita, S., 2007a. Theory of quantitative reconstruction of vegetation I: pollen from large
1133	lakes REVEALS regional vegetation composition. Holocene 17, 229-241.
1134	
1135	Sugita, S., 2007b. Theory of quantitative reconstruction of vegetation II: all you need is
1136	LOVE. Holocene 17, 243–257.
1137	
1138	Sugita, S., Gaillard, M.J., Broström, A., 1999. Landscape openness and pollen records: a
1139	simulation approach. Holocene 9, 409–421.
1140	
1141	Sugita, S., Parshall, T., Calcote, R., Walker, K., 2010. Testing the landscape reconstruction
1142	algorithm for spatially explicit reconstruction of vegetation in northern Michigan and
1143	Wisconsin. Quat. Res. 74, 289–300.
1144	

1145	Swain, A.M., 1973. A history of fire and vegetation in northeastern Minnesota as recorded in
1146	lake sediment. Quat. Res. 3, 383-396.
1147	
1148	Tierney, J.J. (Ed.), 1967. Dicuili Liber de Mensura Orbis Terrae. Scriptores Latini Hiberniae,
1149	vol. 6. Dublin Institute for Advanced Studies, Dublin.
1150	
1151	Tinner, W., Nielsen, E.H., Lotter, A.F., 2007. Mesolithic agriculture in Switzerland? A
1152	critical review of the evidence. Quat. Sci. Rev. 26, 1416tithi.
1153	
1154	Tipping, R., 1994. "Ritual" floral tributes in the Scottish Bronze Age – palynological
1155	evidence. J. Archaeolol. Sci. 21, 133–139
1156	
1157	Tipping, R., 2000. Pollen preservation analysis as a necessity in Holocene palynology, in:
1158	Huntley, J.P., Stallibrass, S. (Eds.), Taphonomy and Interpretation. Symposia of the
1159	Association of Environmental Archaeologists, 14, Oxbow Books, Oxford, pp. 23-33.
1160	
1161	Tipping, R., 2010. Bowmont: an Environmental History of the Bowmont Valley and the
1162	Northern Cheviot Hills, 10 000 BC - AD 2000. Edinburgh, Society of Antiquaries of
1163	Scotland.
1164	
1165	Tipping, R., Bunting, M.J., Davies, A.L., Murray, H., Fraser, S., McCulloch, R., 2009.
1166	Modelling land use around an early Neolithic timber 'hall' in north east Scotland from high
1167	spatial resolution pollen analysis. J. Archaeol. Sci. 36, 140–149.
1168	
1169	Turner, J., 1965. A contribution to the history of forest clearance. Proc. R. Soc. Lond. B. 161,
1170	343–354.
1171	
1172	Turner, J., Peglar, S.M., 1988. Temporally-precise studies of vegetation history, in: Huntley,
1173	B., Webb III, T. (Eds.), Vegetation History. Kluwer, Dordrecht, 753–757.
1174	
1175	Tweddle, J.C., Edwards, K.J., 2010. Pollen preservation zones as an interpretative tool in
1176	Holocene palynology. Rev. Palaeobot. Palynol. 161, 59–76.
1177	

1178	Tweddle, J.C., Edwards, K.J., Fieller, N.R.J., 2005. Multivariate statistical and other
1179	approaches for the separation of cereal from wild Poaceae pollen using a large Holocene
1180	dataset. Veg. Hist. Archaeobot. 14,15–30.
1181	
1182	van Geel, B., Buurman, J., Brinkkemper, O., Schelvis, J., Aptroot, A., van Reenan, G.,
1183	Hakbijl, T., 2003. Environmental reconstruction of a Roman Period settlement site in
1184	Uitgeest (The Netherlands), with special reference to coprophilous fungi. J. Archaeol. Sci. 30,
1185	873–883.
1186	
1187	von Post, L. 1916 (appeared 1918); translated by Davis, M.B., Fægri, K., 1967. Forest tree
1188	pollen in south Swedish peat bog deposits. Pollen Spores 9, 375–401.
1189	
1190	Waller, M.P., 1998. An investigation into the palynological properties of fen peat through
1191	multiple pollen profiles from south-eastern England. J. Archaeol. Sci. 25, 631-642.
1192	
1193	Waller, M., Grant, M.J., Bunting, M.J., Ivison, C., 2012. Modern pollen studies from
1194	coppiced woodlands and their implications for the detection of woodland management in
1195	Holocene pollen records. Rev. Palaeobot. Palynol. 187, 11–28.
1196	
1197	Weinstein, M., 1981. The influence of slope on the pollen spectra. Pollen Spores 23, 381-
1198	387.
1199	
1200	Weinstein-Evron, M., 1994. Biases in archaeological pollen assemblages, in: Davis, O.K.
1201	(Ed.), Aspects of Archaeological Palynology: Methodology and Applications. American
1202	Association of Stratigraphic Palynologists Contributions Series 29, 193–205.
1203	
1204	Welinder, S., 1988. Review of H. Göransson, Neolithic man and the forest environment
1205	around Alvastra Pile Dwelling, Norw. Archaeol. Rev. 21, 129–130.
1206	
1207	Whitehouse, N.J., Schulting, R.J., McClatchie, M., Barratt, P., McLaughlin, T.R., Bogaard,
1208	A., Colledge, S., Marchant, R., Gaffrey, J., Bunting, M.J., 2014. Neolithic agriculture on the
1209	European western frontier: the boom and bust of early farming in Ireland. J. Archaeol. Sci.
1210	51, 181–205.

1212	Whitney, B.S., Dickau, R., Mayle, F.E., Walker, J.H., Soto, J.D., Iriate, J., 2014. Pre-		
1213	Columbian raised-field agriculture and land use in the Bolivian Amazon. Holocene 24, 231-		
1214	241.		
1215			
1216	Whitney, B.S., Rushton, E.A.C., Carson, J.F., Iriarte, J., Mayle, F.E., 2012. An improved		
1217	methodology for the recovery of Zea mays and other large crop pollen, with implications for		
1218	environmental archaeology in the Neotropics. Holocene 22, 1087-1096.		
1219			
1220	Whittington, G., Edwards, K.J., 1999. Landscape scale soil pollen analysis. J. Quat. Sci. 14		
1221	(Quat. Proc. 7), 595–604.		
1222			
1223	Whittle, A., Healy, F., Bayliss, A., 2011. Gathering Time: Dating the Early Neolithic		
1224	Enclosures of Southern Britain and Ireland. Oxbow Books: Oxford.		
1225			
1226	Winterbottom, S.J., Long, D., 2006. From abstract digital models to rich virtual		
1227	environments. Landscape contexts in Kilmartin Glen, Scotland. J. Archaeol. Sci. 33, 1356-		
1228	1367.		
1229			
1230	Woodbridge, J., Fyfe, R.M., Roberts, N., Downey, S., Edinborough, K., Shennan, S., 2014.		
1231	The impact of the Neolithic agricultural transition in Britain: a comparison of pollen-based		
1232	land cover and archaeological ¹⁴ C date-inferred population change. J. Archaeol. Sci. 51, 216-		
1233	224.		
1234			
1235	Xu, Q.H., Cao, X.Y., Tian, F., Zhang, S.R., Li, Y.C., Li, M.Y., Li, J., Liu, Y.L., Liang, J.,		
1236	2014. Relative pollen productivities of typical steppe species in northern China and their		
1237	potential in past vegetation reconstruction. Science China – Earth Sciences 57, 1254–1266.		
1238			
1239	Yeloff, D.E., Hunt, C.O., 2005. Fluorescence microscopy of pollen and spores: a tool for		
1240	investigating environmental change. Rev. Palaeobot. Palynol. 133, 203-219.		

1242 **Figure captions**

1243

1244 Fig. 1. Data relating to palynological publications (n = 211) contained in *Journal of*

1245 Archaeological Science, 1974-2014. Data were extracted using the advanced search facility

within the Elsevier home page of the journal, searching for 'pollen' or 'palynology' within

1247 title, abstract or keywords of articles, review articles and short communications: (a) number

1248 of palynological papers within the journal per annum; (b) total number of papers within the

journal per annum; (c) palynological papers as a percentage of total papers within the journalper annum.

1251

1252 Fig. 2. Map showing countries mentioned in the text (with the exception of Sarawak).

1253

1254 Fig. 3. The site of Á Sondum, Faroe Islands, is located beneath the grass-roofed building at

the bottom right of the picture (photograph by K.J. Edwards). The lower diagram shows

1256 calibrated ¹⁴C dates for archaeological contexts from Á Sondum compared to the time of

appearance of *Hordeum*-type pollen from Hov (see text and Church et al., 2013 for further

1258 details). A – lower peat ash patch; B – upper peat ash patch; C – longhouse external midden;

1259 D –longhouse central hearth; E – *Hordeum*-type pollen percentages from the site of Hov

1260 (pollen sum c. 500 total land pollen (TLP); F – *Hordeum*-type pollen percentages from Hov,

- 1261 optimised pollen sum estimated at c. 1500 TLP.
- 1262

1263 Fig. 4. *Betula pubescens* (downy birch) growing on lava fields close to Mývatn, northeast

1264 Iceland (photo by K.J. Edwards). The graph on the right shows pollen percentage data for *B*.

1265 *pubescens* from Helluvaðstjörn, with confidence intervals at the 2σ level (see text and

1266 Lawson et al., 2007 for further details).

1267

1268 Fig. 5. Photograph at the top of the diagram shows a Norse building at Sissarluttoq, Eastern

1269 Settlement, Greenland (photo K.J. Edwards). The palynological spectra (selected taxa only)

1270 in the lower diagram span the time of Norse settlement (*landnám*) and come from lake mud

- 1271 contained in a small pond beside the ruins at Sissarluttoq. The introduction of people and
- domesticated animals into a pristine environment around AD 1000 (SSQ-1/2 zone boundary)
- 1273 resulted in a reduction in pollen from shrubs (e.g. *Salix*) and grazing-sensitive herbs (e.g.
- 1274 Apiaceae), and an expansion in anthropochores (e.g. Lactuceae), apophytes (e.g. Rumex

38

1275 *acetosella*), coprophilous fungal spores (HdV-55A, -113 and -368), and microscopic

1276 charcoal. The reverse pattern can be seen following abandonment of the site around AD 1400

1277 (SSQ-3/4 boundary). For the full dataset and discussion, see Edwards et al. (2011b).

1278

1279 Fig. 6. Anthropogenically enhanced plaggen soils can yield useful pollen data, demonstrated 1280 here using pollen sites in Greenland (Atikilleq, Vatnahverfi; Ledger et al., 2015) and the UK 1281 (Village Bay, Hirta, St Kilda; Donaldson et al., 2009). (a) coastal section at Atikilleq where 1282 the plaggen deposit could be traced over a distance of ~ 20 m (photo by J.E. Schofield); (b) the sampled section at Atikilleq comprising basal natural soil, plaggen (organic-rich sandy 1283 1284 soil containing charcoal and charred bone fragments, ~21 cm thickness) and a surface 1285 capping of sandy soil and turf (photo by J.E. Schofield); (c) summary pollen spectra from 1286 Atikilleq indicating relatively high concentrations of pollen (dominated by Poaceae, Cyperaceae and *Ranunculus acris*-type) from the start of woodland reduction (*landnám*); (d) 1287 1288 Consumption Dyke formed from field-gathered boulders and stones (constructed AD 1830) 1289 in Village Bay underlain by plaggen soils (soil profile 8 was in the centre of the picture, photo by C. Deacon); (e) soil profile 8, Village Bay (72 cm depth, photo by C. Deacon); (f) 1290 1291 summary diagram from the Village Bay profiles showing the occurrence of some of the main 1292 pollen types (% TLP, upper scale beneath diagram) and total pollen concentration (grains cm⁻

1293 ³ wet sediment, lower scale).

1294

1295 Fig. 7. Part of the West Mouth of the Great Cave of Niah, Sarawak, taken from the rockfall in 1296 the southern passage in 2008 (photograph by C.O. Hunt). The pollen sample transect (line 1297 diagram) is in the Archaeological Reserve to the far side of the cave mouth, just beyond the 1298 shelter at that side of the cave. Percentage pollen fallout for major ecological groups per year 1299 on a transect running inside the cave from the entrance zone (data from Hunt and Rushworth, 1300 2005) show that the main source for pollen in the first 25 m of the transect is airfall, with 1301 assemblages closely mirroring those from taphonomic samples in the forests outside the cave. The influence of bat and bird vectors on pollen assemblages beyond 25 m into the transect, 1302 1303 where swiftlet nests and bat roosts are abundant, can be seen in the high percentages of 1304 mangrove pollen and low frequencies of open-ground taxa. 1305

Fig. 8. Fluorescence micrographs and intensity value graphs (red, green and blue light,relative to a greyscale from 0 [no light] to 256) for pollen and spores from the basal peats on

Dooncarton Mountain, Co. Mayo, Ireland (Hunt et al. 2007). (a) image of two *Corylus* grains,
the upper being recycled and showing a typical dull orange colour, the lower showing the
brighter yellow colours typical *of in-situ* material; (b) intensity analysis of *in-situ Corylus*grain shown in (a); (c) intensity analysis of recycled *Corylus* grain shown in (a). Note that all
three colour bands show lower intensity; (d) image of thermally mature (burnt) *Polypodium*grain showing the very bright pale blue fluorescence typical of burned material; (e) intensity
analysis of the thermally mature *Polypodium* grain shown in (d). Note that the blue band

shows high intensity, but that there is virtually no fluorescence in the red wavelengths. (For

- 1316 greater clarity, see the on-line colour version).
- 1317

1318 Fig. 9. Schematic diagrams illustrating the key inputs and modelling programmes used within

1319the Landscape Reconstruction Approach (LRA) and the Multiple Scenario Approach (MSA)

modified from Bunting and Middleton (2009). Both modelling approaches draw on pollen

1321 productivity estimates (PPEs) and fall speed of pollen, and use the same pollen dispersal and

1322 deposition models. The LRA requires raw pollen counts as input data; the MSA requires raw

1323 pollen count data for evaluation of simulated pollen proportions.

1324

1325 Fig. 10. LRA-based estimates of local vegetation cover within the NSAP (necessary source

area of pollen) of sixteen sites (designated by abbreviations) on Exmoor (indicative

1327 photograph by Ralph M. Fyfe) for the time period 1500-1000 cal BP. For each site, the

regional vegetation is estimated in REVEALS using the other 15 sites, followed by

estimating local vegetation for that site using LOVE. The error bars represent 2σ confidence limits.

1331

1332 Fig, 11. A simulation of broad vegetation zones on Exmoor (upper panel). Zones are

differentiated based on a combination of elevation and slope, and follow archaeological

interpretations of the early medieval period (Rippon et al., 2006); vegetation is kept simple,

1335 with only five taxa. Forty-nine sets of simulated pollen loadings have been generated from

- 1336 within the inset box, and are illustrated in the lower panel. Full details of the simulation can
- 1337 be found in Fyfe (2006). (For greater clarity, see the on-line colour version).

1338

40

Table 1. Numbers of palynological papers appearing in selected journals since their dates of release.

Journal	Period covered	Number of palynological	Mean number of palynological
		papers*	papers per annum**
The Holocene	1991-2014	627	26.13
Quaternary Science Reviews	1982-2014	608	18.42
Quaternary International	1989-2014	476	18.31
Palaeogeography, Palaeoclimatology, Palaeoecology	1965-2014	792	15.84
Journal of Quaternary Science	1986-2014	398	13.72
Quaternary Research	1970-2014	606	13.47
Boreas	1972-2014	336	7.81
Journal of Archaeological Science	1974-2014	211	5.15

* Based on the words 'pollen' or 'palynology' appearing within the title, abstract or keywords of articles, review articles and short communications, where these are ascertainable within the relevant search engines of the journal home pages. There is likely to be uncertainty in these figures.

** These figures are not normalized for annual journal length.

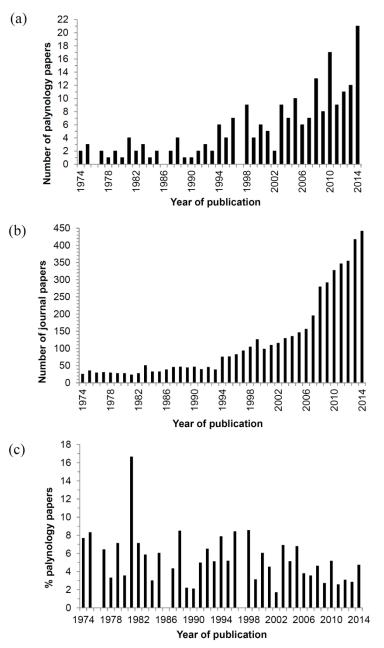


Figure 2 colour Click here to download high resolution image

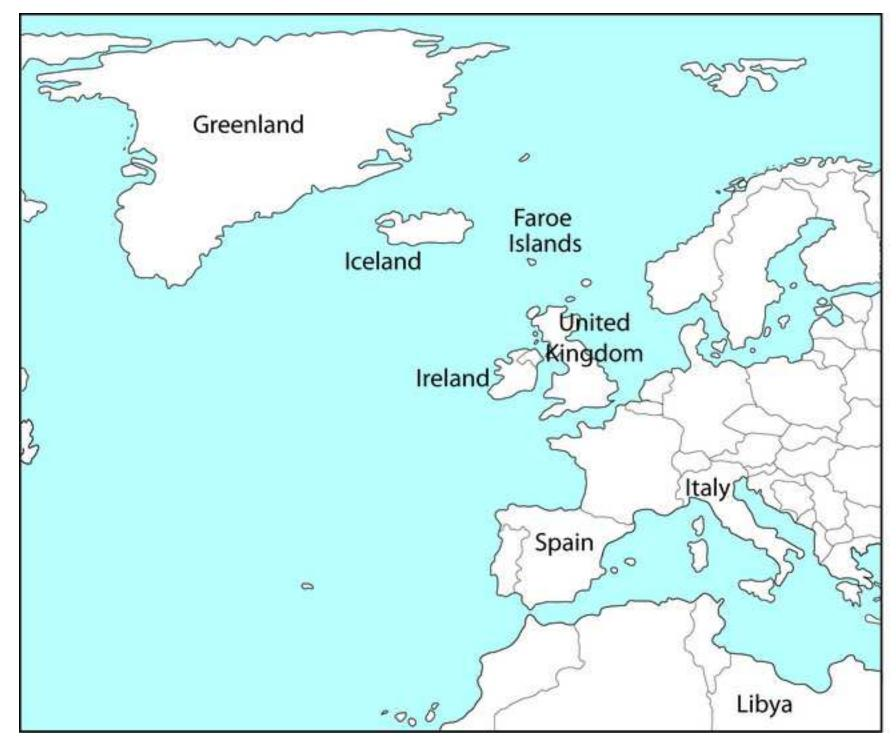
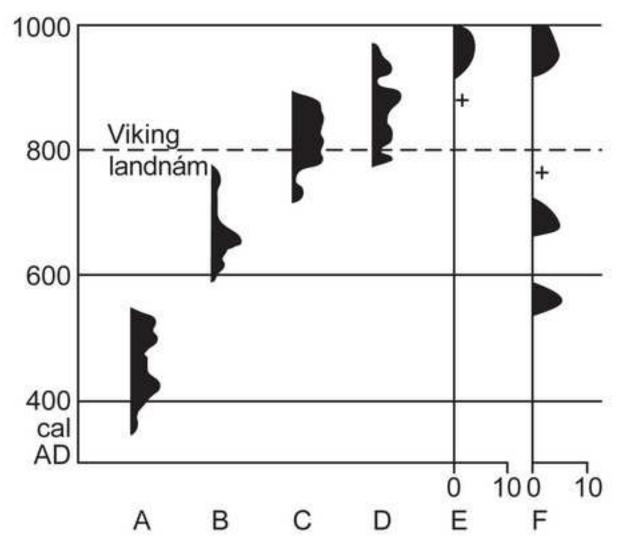
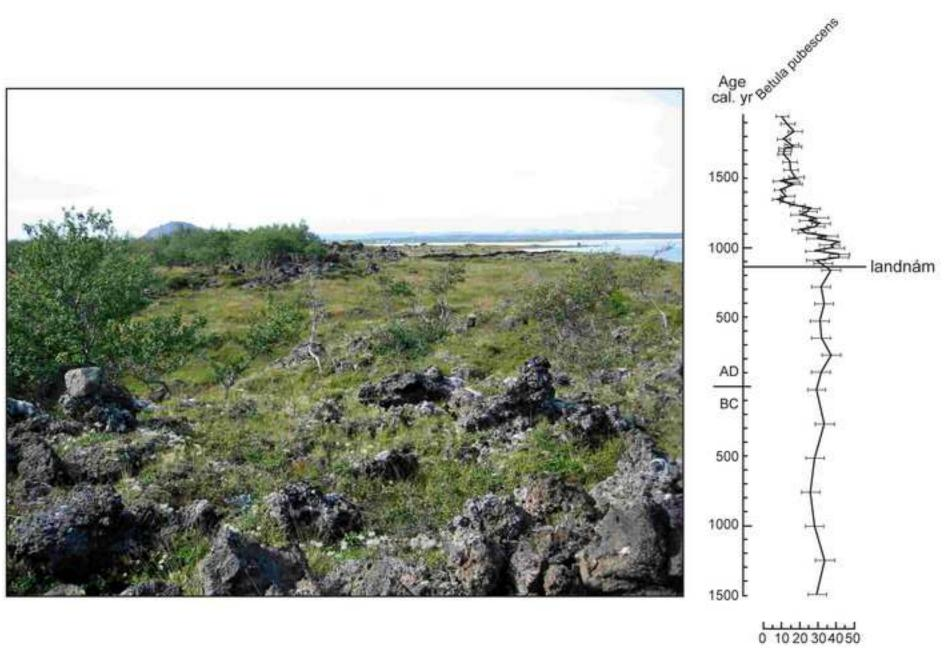


Figure 3 colour Click here to download high resolution image



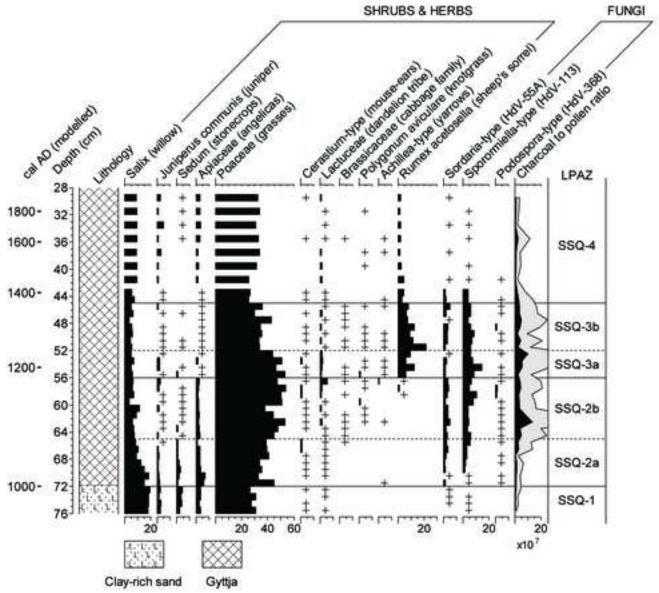




% TLP

Figure 5 colour Click here to download high resolution image









Figure 7 colour Click here to download high resolution image



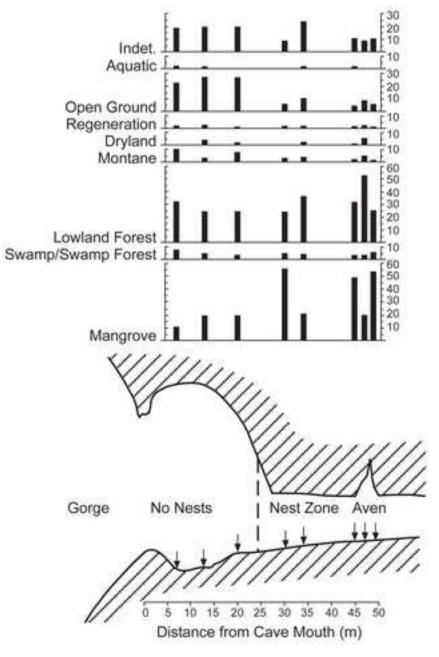
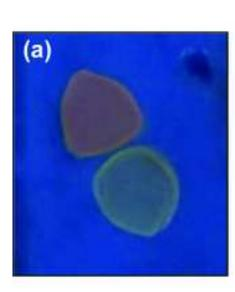
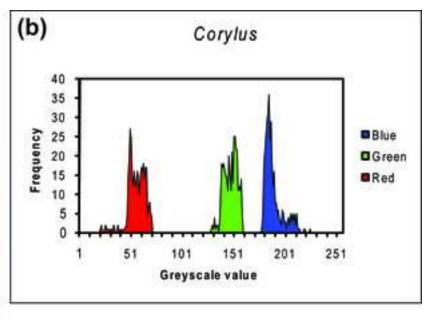
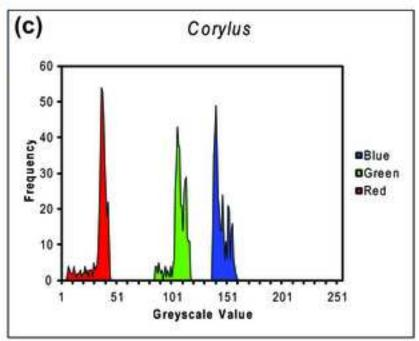


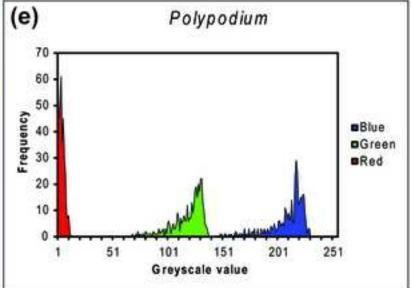
Figure 8 colour Click here to download high resolution image











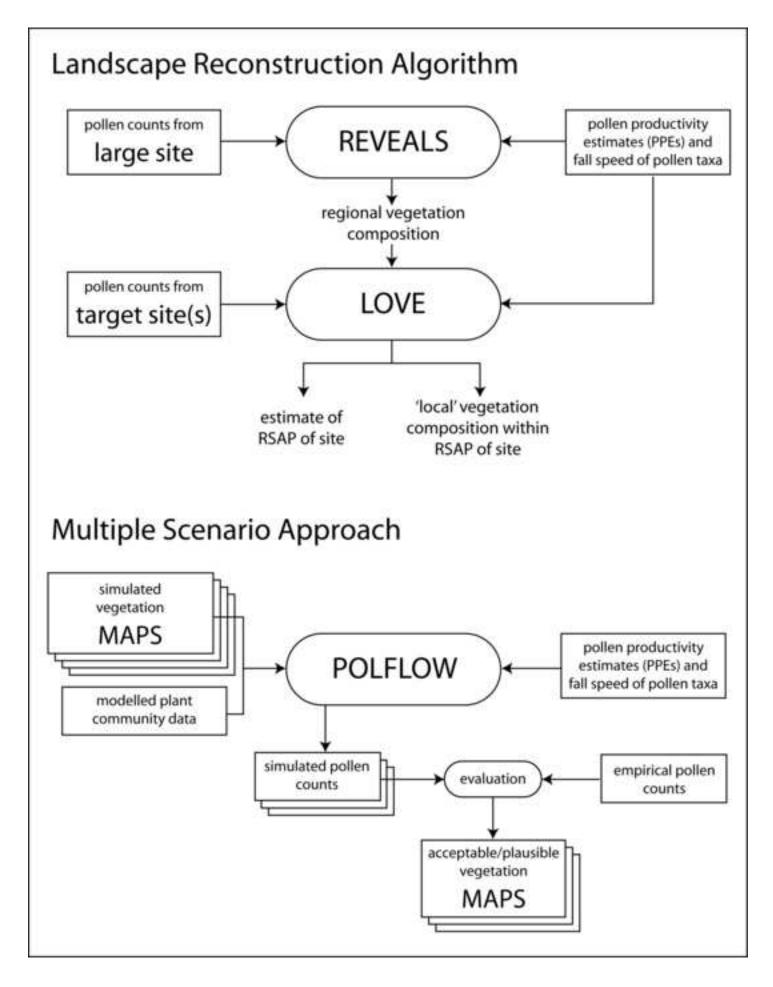


Figure 10 colour Click here to download high resolution image

